City Commission meetings are broadcast live on TV Fargo Channel 56 and online at www.FargoND.gov/streaming. They are rebroadcast Mondays at 5:00 p.m., Thursdays at 7:00 p.m. and Saturdays at 8:00 a.m. They are also included in the video archive at www.FargoND.gov/citycommission. ***PLEASE NOTE that in an effort to exercise the CDC's Prevention guidelines pertaining to social distancing and gatherings the number of individuals in attendance of the meeting will be limited. Members of the public and media are encouraged to view the meeting in an alternative method, including the following: via a livestream hosted on the City of Fargo's Facebook (questions and comments will be monitored during the Commission Meeting) and Twitter accounts, on the web at www.TVFargo.com or via the Fargo Access Channel 56.

- A. Pledge of Allegiance.
- B. Roll Call.
- C. Approve Order of Agenda.
- D. Minutes (Regular Meeting, May 4, 2020).

CONSENT AGENDA - APPROVE THE FOLLOWING:

- 1. Site Authorizations for Games of Chance:
 - a. Plains Art Museum at Big Top Bingo, King Pin Casino The Bowler, Blue Wolf Casino West Acres Bowl and Wild Bill's Sports Saloon.

. . Coss Drive

- b. Red River Human Services Foundation at The Elks Lodge #260 and The Northern.
- c. Jon Greenley Amvets Post #7 at Amvets and Hi-Ho Burgers & Brews.
- d. ND Association for the Disabled, Inc. at Cowboy Jack's, Bulldog Tap, O'Kelly's and Shotgun Sally's Rock N Roll Saloon.
- e. American Gold Gymnastics, Inc. at Sidestreet Grille & Pub and The Box.
- f. Special Olympics ND at Rooters Bar.
- 2. Applications for Games of Chance:
 - a. FM AM Rotary for a sports pool from 9/14/20 to 2/7/21.
 - b. El Zagal Provost Unit for a sports pool from 9/13/20 to 12/31/20.
 - c. Essentia Health Fargo Foundation for a raffle board on 6/11/20.
- 3. Purchase Agreement with Peggy J. Barnum for property located at 775 Royal Oaks Drive North (Project No. FM-19-B).
- 4. Right of Way Use Agreement with Frank Leland Watkins for work at 1 8th Street South.
- 5. LOMR Payment Agreement to be used for future LOMR infrastructure requests incorporated into the City of Fargo Improvement Project.
- 6. Bid advertisement for Project No. BP-00-57.
- 7. Receive and file General Fund Budget to Actual through April 2020 (unaudited).
- 8. 90-day extension of FMLA for Firefighter Nick Mitchell.

- Page Service Agreement for Shelter Manager with the ND Department of Emergency Services and ND Department of Human Services.
 - 10. DMF/Impact/Alex Stern Foundations Emergency Grant Agreement with the Gladys Ray Shelter.
 - Notice of Grant Award with the ND Department of Health for the Ryan White Part B Program (CFDA #93.917).
 - 12. Set June 1, 2020 at 5:15 p.m. as the date and time for a hearing on a dangerous building at 114 15th Street South.
 - 13. Bid award for the 2020/2021 highway deicing salt contract (RFP20080).
 - 14. Bid award for one log loader (RFP20052).
 - 15. Extend the Services Agreement Lawn Maintenance Services with Valley Green and Associates and Glacier Snow Management Company for the 2020 mowing season.
 - Contracts and bonds for heating pump replacement at the FARGODOME (RFP20081) and Wastewater Treatment Facility Phase IIB Expansion Project (AFB20036).

A State of Woodbay

- 17. Bills.
- 18. Contract and bond for Improvement District No. NN-19-A1.
- 19. Contract Award to Apex Engineering for consulting services (Improvement District No. BR-22-A0).
- 20. Change Order No. 1 for an increase of \$23,638.00 for Improvement District No. BR-20-C0.
- 21. Change Order No. 1 for adjustments to the phasing sequence for Improvement District No. BR-20-C1.
- 22. Change Order No. 16 for an increase of \$13,996.56 for Improvement District No. BR-18-B1.
- 23. Memorandum of Offer to Landowner for Temporary Easement with Adam and Julie Hollingsworth for Improvement District No. BN-20-C1.
- 24. Bid award for Improvement District Nos. AN-19-J1, BN-20-E1, BN-20-F1, PN-20-A1 and SL-20-C1.
- 25. Create Improvement District Nos. BN-20-H and BN-20-K.

REGULAR AGENDA:

- 26. Presentation by Gate City Bank regarding the Neighborhood Revitalization Initiative (NRI) Program.
- 27. Presentation of the 2019 Fire Department Annual Report.

Page 8. Public Hearings - 5:15 pm:

- a. CONTINUE to 6/1/20 Application filed by Spirit Properties d/b/a Edgewood Tavern for a Class "FA-Golf" Alcoholic Beverage License at 19 Golf Course Avenue North; continued from the 4/20/20 Regular Meeting.
- b. Application filed by Financial Business Systems, Inc. for a property tax exemption for a project located at 4601 33rd Avenue South, which the applicant will use in the operation of a software development company in the real estate industry.
- c. Amendments to the 2019 Action Plan and Citizen Participation Plan/Community Development Block Grant (CBDG) and HOME Investment Partnerships Programs.
- d. Renaissance Zone Project for Epic Gateway North Real Estate Holdings, LLC, for a new construction project located at 300 Main Avenue.
- e. 701 Brew Addition (702 and 706 12th Street North; 701 University Drive North); approval recommended by the Planning Commission on 3/3/20:
 - Zoning Change from MR-3, Multi-Dwelling Residential and DMU, Downtown Mixed Use to DMU, Downtown Mixed Use.
 - 2. 1st reading of rezoning Ordinance.
 - 3. Plat of 701 Brew Addition.
- f. Golden Valley Third Addition (6737 25th Street South and 6907 26th Street South); approval recommended by the Planning Commission on 11/5/19:
 - 1. Zoning Change from AG, Agricultural to SR-4, Single-Dwelling Residential and P/I, Public and Institutional with a C-O, Conditional Overlay.
 - 2. 1st reading of rezoning Ordinance.
 - 3. Plat of Golden Valley Third Addition.
- g. Hearing on a dangerous building located at 1007 8th Avenue North.
- 29. Recommendation for an interim policy on boulevard gardens.
- 30. State Water Commission request for Cost Reimbursement for FM Diversion Flood Project Costs in the amount of \$1,432,479.03.
- 31. Applications for property tax exemptions for improvements made to buildings:
 - a. Bradley and Ann Williams, 4336 Carrie Rose Lane South (3 year).
 - b. Kjera Properties I LLC, 1416 1st Avenue South (5 year).
 - c. Courtney and Kelly Schutt, 3413 Bohnet Boulevard North (5 year).
 - d. Guy Thomas Jr., 421 23rd Street South (5 year).
- 32. Recommendation to approve the Agreement with the Fargo Municipal Airport Authority to extend the notice of termination date in the Memorandum of Understanding with the Fargo Municipal Airport Authority.
- 33. Discussion regarding the Moratorium pertaining to the retail sale of alcoholic beverages.
- 34. COVID-19 Update:
 - a. Health Update.
 - b. Red River Valley Taskforce Update.
 - c. CARES Act-Emergency Fund Relief Update.

Page 4 d. Community Response and Partnerships.

People with disabilities who plan to attend the meeting and need special accommodations should contact the Commission Office at 701.241.1310. Please contact us at least 48 hours before the meeting to give our staff adequate time to make arrangements.

. 7 x3ma

Minutes are available on the City of Fargo website at www.FargoND.gov/citycommission.





G	(<u> </u>	(
Site	License Nu	mber
(Attorne	ey General L	lse Only)

ull, Legal Name of Gaming Organization	PLAINS ART MUSEUM
--	-------------------

The above organization is hereby authorized to conduct games of chance under the license granted by the Attorney General of the State of North Dakota at the following location

			*
Name of Location BIG TOP BINGO	***		
Street 901 25TH ST S	City FARGO	ZIP Code 58103	County
Beginning Date(s) Authorized 7/1/20	Ending Date(s) Author	ized 6/30/21	Number of twenty-one tables if zero, enter "0": 0
Specific location where games of chance will be conducted <u>and</u> played at the site (required)	NTIRE FACILLITY - EXC	CLUDING RESTROOMS A	ND OFFICE AREAS
If conducting Raffle or Poker activity provide date(s) of	or month(s) of event(s) if kr	nown	
RESTRICTIONS (City/County Use Only)			
Days of week of gaming operations (if restricted)		Hours of gaming (if rest	ricted)
ACTIVITY TO BE CONDUCTED Please cl	heck all applicable ga	mes to be conducted at	site (required)
Bingo ELECTRONIC Quick Shot Bingo Raffles ELECTRONIC 50/50 Raffle Pull Tab Jar Pull Tab Dispensing Device ELECTRONIC Pull Tab Device	Club Special Tip Board Seal Board Punchboard Prize Board Prize Board		Sports Pools Twenty-One Poker Calcuttas Paddlewheels with Tickets Paddlewheel Table
APPROVALS			
Attorney General			Date
Signature of City/County Official			Date 5/18/2020
PRINT Name and official position of person signing on	behalf of city/county above		
Steve Sprague/City Auditor			

INSTRUCTIONS:

- 1. City/County-Retain a copy of the Site Authorization for your files.
- 2. City/County-Return the original Site Authorization form to the Organization.
- 3. Organizations Send the **original**, **signed**, Site Authorization to the <u>Office of Attorney General</u> with any other applicable licensing forms for final approval.

RETURN ALL DOCUMENTS TO:

Office of Attorney General Licensing Section 600 E Boulevard Ave, Dept. 125 Bismarck, ND 58505-0040





G()	_
Site License Number	
(Attorney General Use Only)	

Full, Legal Name of Gaming Organization	PLAINS	ART	MUSEU	M
---	--------	-----	-------	---

The above organization is hereby authorized to conduct games of chance under the license granted by the Attorney General of the State of North Dakota at the following location

William Control of the Control of th			
Name of Location KING PIN CASINO - (T	HE BOWLER)		
Street 2630 S. UNIVERSITY DR. S.	City FARGO	ZIP Code 58103	County
Beginning Date(s) Authorized 7/1/20	Ending Date (-) Authority	6/30/21	Number of twenty-one tables if zero, enter "0": 6
Specific location where games of chance will be conducted and played at the site (required)	ITIRE FACILLITY - EXCLUE	DING RESTROOMS ANI	O OFFICE AREAS
If conducting Raffle or Poker activity provide date(s) of	or month(s) of event(s) if known	POKER DATE TO B	E DETERMINED
RESTRICTIONS (City/County Use Only)			
Days of week of gaming operations (if restricted)		Hours of gaming (if restric	,
ACTIVITY TO BE CONDUCTED Please ch	neck all applicable games	to be conducted at si	te (required)
Bingo ELECTRONIC Quick Shot Bingo Raffles ELECTRONIC 50/50 Raffle Pull Tab Jar Pull Tab Dispensing Device ELECTRONIC Pull Tab Device	Club Special X Tip Board X Seal Board Punchboard Prize Board Prize Board	ng Device	Sports Pools Twenty-One Poker Calcuttas Paddlewheels with Tickets Paddlewheel Table
APPROVALS			
Attorney General			Date
Signature of City/County Official			Date 5/18/2020
PRINT Name and official position of person signing on	behalf of city/county above		
Steve Sprague/City Auditor			

INSTRUCTIONS:

- 1. City/County-Retain a copy of the Site Authorization for your files.
- 2. City/County-Return the original Site Authorization form to the Organization.
- 3. Organizations Send the **original**, **signed**, Site Authorization to the <u>Office of Attorney General</u> with any other applicable licensing forms for final approval.

RETURN ALL DOCUMENTS TO:

Office of Attorney General Licensing Section 600 E Boulevard Ave, Dept. 125 Bismarck, ND 58505-0040





G	(_)
Sit	e License Nu	mber
(Attorn	ey General L	Jse Only)

Full, Legal Name of Gaming Organization PLAINS ART MUSEUM

The above organization is hereby authorized to conduct games of chance under the license granted by the Attorney General of the State of North Dakota at the following location

Name of Location BLUE WOLF CASINO -	(WEST ACRES BOWL)		
Street 3402 INTERSTATE BLVD S	City FARGO	ZIP Code 58103	County
Beginning Date(s) Authorized 7/1/20	Ending Date(s) Authorized	6/30/21	Number of twenty-one tables if zero, enter "0": 6
Specific location where games of chance will be conducted <u>and</u> played at the site (required) ENT	TIRE FACILLITY - EXCLU	DING RESTROOMS AN	D OFFICE AREAS
If conducting Raffle or Poker activity provide date(s) or	month(s) of event(s) if known	POKER DATE TO B	E DETERMINED
RESTRICTIONS (City/County Use Only)		~	
Days of week of gaming operations (if restricted)		Hours of gaming (if restric	ted)
ACTIVITY TO BE CONDUCTED Please che	eck all applicable games	s to be conducted at si	te (required)
Bingo ELECTRONIC Quick Shot Bingo Raffles ELECTRONIC 50/50 Raffle Pull Tab Jar Pull Tab Dispensing Device ELECTRONIC Pull Tab Device	Club Special Tip Board Seal Board Punchboard Prize Board Prize Board	ing Device	Sports Pools Twenty-One Poker Calcuttas Paddlewheels with Tickets Paddlewheel Table
APPROVALS			
Attorney General			Date
Signature of City/County Official			Date 5/18/2020
PRINT Name and official position of person signing on be	ehalf of city/county above		
Steve Sprague/City Auditor			

INSTRUCTIONS:

- 1. City/County-Retain a copy of the Site Authorization for your files.
- 2. City/County-Return the original Site Authorization form to the Organization.
- 3. Organizations Send the **original**, **signed**, Site Authorization to the <u>Office of Attorney General</u> with any other applicable licensing forms for final approval.

RETURN ALL DOCUMENTS TO:

Office of Attorney General Licensing Section 600 E Boulevard Ave, Dept. 125 Bismarck, ND 58505-0040





G)_
Site	License Nun	nber
(Attorne	y General U	se Only)

Full, Legal Name of Gaming Organization	PLAINS ART	MUSEUM
---	------------	--------

The above organization is hereby authorized to conduct games of chance under the license granted by the Attorney General of the State of North Dakota at the following location

Name of Location WILD BILL'S SPORTS SA	ALOON		
Street 1776 45TH ST S	City FARGO	ZIP Code 58103	CASS
Beginning Date(s) Authorized 7/1/20	Ending Date(s) Authorized	6/30/21	Number of twenty-one tables if zero, enter "0": 1
Specific location where games of chance will be conducted <u>and</u> played at the site (required) ENTI	RE FACILLITY - EXCLUD	ING RESTROOMS AND	O OFFICE AREAS
If conducting Raffle or Poker activity provide date(s) or r	nonth(s) of event(s) if known		
RESTRICTIONS (City/County Use Only)			
Days of week of gaming operations (if restricted)		Hours of gaming (if restrict	ed)
ACTIVITY TO BE CONDUCTED Please che	ck all applicable games	to be conducted at sit	te (required)
Bingo ELECTRONIC Quick Shot Bingo Raffles ELECTRONIC 50/50 Raffle Pull Tab Jar Pull Tab Dispensing Device ELECTRONIC Pull Tab Device	Club Special X Tip Board X Seal Board Punchboard Prize Board Prize Board	ng Device	Sports Pools Twenty-One Poker Calcuttas Paddlewheels with Tickets Paddlewheel Table
APPROVALS			
Attorney General			Date
Signature of City/County Official			Date 5/18/2020
PRINT Name and official position of person signing on bel	half of city/county above		
Steve Sprague/City Auditor			1

INSTRUCTIONS:

- 1. City/County-Retain a copy of the Site Authorization for your files.
- 2. City/County-Return the original Site Authorization form to the Organization.
- 3. Organizations Send the **original**, **signed**, Site Authorization to the <u>Office of Attorney General</u> with any other applicable licensing forms for final approval.

RETURN ALL DOCUMENTS TO:

Office of Attorney General Licensing Section 600 E Boulevard Ave, Dept. 125 Bismarck, ND 58505-0040

Page 9



GAMING SITE AUTHORIZATIONOFFICE OF ATTORNEY GENERAL SFN 17996 (02/2018)



G()_	
Site License Number	
(Attorney General Use Only)	

Full, Legal Name of Gaming Organization Red River Human Services Foundation

The above organization is hereby authorized to conduct games of chance under the license granted by the Attorney General of the State of North Dakota at the following location

Name of Location The Elks Lodge #260			
Street 3435 North Broadway	City Fargo	ZIP Code 58102	County Cass
Beginning Date(s) Authorized 7/1/20	Ending Date(s) Author	rized 6/30/21	Number of twenty-one tables if zero, enter "0":
Specific location where games of chance will be conducted <u>and</u> played at the site (required)	Saming area is the entire	bar (except restrooms/o	
f conducting Raffle or Poker activity provide date(s)	or month(s) of event(s) if k	nown	
RESTRICTIONS (City/County Use Only)			
Pays of week of gaming operations (If restricted)		Hours of gaming (if re	estricted)
ACTIVITY TO BE CONDUCTED Please	check all applicable ga	ames to be conducted	at site (required)
Bingo ELECTRONIC Quick Shot Bingo	Club Special Tip Board		Sports Pools Twenty-One
Raffles	Seal Board		Poker
ELECTRONIC 50/50 Raffle Pull Tab Jar	Punchboard		Calcuttas
Pull Tab Dispensing Device ELECTRONIC Pull Tab Device	Prize Board Prize Board Dis	nensina Dovico	Paddlewheels with Tickets
ELECTRONIC Pull Tab Device		pensing Device	Paddlewheel Table
PPROVALS			
torney General			Date
gnature of City/County Official			Date 5/18/2020
RINT Name and official position of person signing or	behalf of city/county above	9	3/10/2020
Steve Sprague/City Auditor			

INSTRUCTIONS:

- 1. City/County-Retain a copy of the Site Authorization for your files.
- 2. City/County-Return the original Site Authorization form to the Organization.
- 3. Organizations Send the **original**, **signed**, Site Authorization to the <u>Office of Attorney General</u> with any other applicable licensing forms for final approval.

RETURN ALL DOCUMENTS TO:

Office of Attorney General Licensing Section 600 E Boulevard Ave, Dept. 125 Bismarck, ND 58505-0040





G()
Site License Number	
(Attorney General Use Only	/)

Full, Legal Name of Gaming Organization Red River Human Services Found	datio
--	-------

The above organization is hereby authorized to conduct games of chance under the license granted by the Attorney General of the State of North Dakota at the following location

Name of Location The Northern			
Street 325 10th St. N	City Fargo	ZIP Code 58102	County Cass
Beginning Date(s) Authorized 7/1/20	Ending Date(s) Author	Number of twenty-one tables if zero, enter "0": 3	
Specific location where games of chance will be conducted and played at the site (required) SW	area of Bombshelter	- northern area of main bar	/ Gaming area is the entire bar
If conducting Raffle or Poker activity provide date(s) or	month(s) of event(s) if k	nown	
RESTRICTIONS (City/County Use Only)			
Days of week of gaming operations (if restricted)		Hours of gaming (if rest	ricted)
ACTIVITY TO BE CONDUCTED Please ch Bingo ELECTRONIC Quick Shot Bingo Raffles ELECTRONIC 50/50 Raffle Youll Tab Jar Pull Tab Dispensing Device ELECTRONIC Pull Tab Device	Club Special Tip Board Seal Board Punchboard Prize Board Dis		site (required) Sports Pools Twenty-One Poker Calcuttas Paddlewheels with Tickets Paddlewheel Table
APPROVALS			*
Attorney General			Date
Signature of City/County Official			Date 5/18/2020
PRINT Name and official position of person signing on b Steve Sprague/City Auditor	ehalf of city/county above	9	

INSTRUCTIONS:

- 1. City/County-Retain a copy of the Site Authorization for your files.
- 2. City/County-Return the original Site Authorization form to the Organization.
- 3. Organizations Send the **original**, **signed**, Site Authorization to the <u>Office of Attorney General</u> with any other applicable licensing forms for final approval.

RETURN ALL DOCUMENTS TO:

Office of Attorney General Licensing Section 600 E Boulevard Ave, Dept. 125 Bismarck, ND 58505-0040





G	()
S	ite License Num	ber
(Attori	ney General Us	e Only)

Full, Legal Name of Gaming Organization Jon	Greenley Amvets Post # 7	

The above organization is hereby authorized to conduct games of chance under the license granted by the Attorney General of the State of North Dakota at the following location

Name of Location Armvets			
Street 1001 1st Ave S.	City Fargo	ZIP Code 58103	County
Beginning Date(s) Authorized 7/1/20	Ending Date(s) Authorize	ed 6/30/21	Number of twenty-one tables if zero, enter "0": 0
Specific location where games of chance will be conducted <u>and</u> played at the site (required) Wes	st Wall - Where Alcohol	can be Served	
If conducting Raffle or Poker activity provide date(s) or	month(s) of event(s) if know	wn	
RESTRICTIONS (City/County Use Only)			
Days of week of gaming operations (if restricted)		Hours of gaming (if rest	,
ACTIVITY TO BE CONDUCTED Please che Bingo ELECTRONIC Quick Shot Bingo X Raffles ELECTRONIC 50/50 Raffle Pull Tab Jar Pull Tab Dispensing Device ELECTRONIC Pull Tab Device	Club Special Tip Board Seal Board Punchboard Prize Board Dispe		site (required) X Sports Pools Twenty-One Poker Calcuttas Paddlewheels with Tickets Paddlewheel Table
APPROVALS			
Attorney General			Date
Signature of City/County Official			Date 5/18/2020
PRINT Name and official position of person signing on be Steve Sprague/City Auditor	half of city/county above		

INSTRUCTIONS:

- 1. City/County-Retain a copy of the Site Authorization for your files.
- 2. City/County-Return the original Site Authorization form to the Organization.
- 3. Organizations Send the **original**, **signed**, Site Authorization to the <u>Office of Attorney General</u> with any other applicable licensing forms for final approval.

RETURN ALL DOCUMENTS TO:

Office of Attorney General Licensing Section 600 E Boulevard Ave, Dept. 125 Bismarck, ND 58505-0040





G	()
Sit	te License Nur	nber
(Attorn	iey General U	se Only)

Full, Legal Name of Gaming Organization	on Greenley Amvets Post # 7

The above organization is hereby authorized to conduct games of chance under the license granted by the Attorney General of the State of North Dakota at the following location

Name of Location Hi - Ho Burgers & Brew			
Street 3051 25th St S	City Fargo	ZIP Code 58103	County
Beginning Date(s) Authorized 7/1/20	ginning Date(s) Authorized 7/1/20 Ending Date(s) Authorized 6/30/21		Number of twenty-one lables if zero, enter "0":
Specific location where games of chance will be conducted and played at the site (required)	uth Wall - South Addit	ion Bar Side	
If conducting Raffle or Poker activity provide date(s) o	r month(s) of event(s) if k	nown	
RESTRICTIONS (City/County Use Only)			
Days of week of gaming operations (if restricted)		Hours of gaming (if rest	iricted)
ACTIVITY TO BE CONDUCTED Please ch Bingo ELECTRONIC Quick Shot Bingo Raffles ELECTRONIC 50/50 Raffle Pull Tab Jar Pull Tab Dispensing Device ELECTRONIC Pull Tab Device	Club Special Tip Board Seal Board Punchboard Prize Board Dis		site (required) Sports Pools Twenty-One Poker Calcuttas Paddlewheels with Tickets Paddlewheel Table
APPROVALS			
ultorney General			Date
ignature of City/County Official			Date 5/18/2020
RINT Name and official position of person signing on b Steve Sprague/City Auditor	ehalf of city/county above		

INSTRUCTIONS:

- 1. City/County-Retain a copy of the Site Authorization for your files.
- 2. City/County-Return the original Site Authorization form to the Organization.
- 3. Organizations Send the **original**, **signed**, Site Authorization to the <u>Office of Attorney General</u> with any other applicable licensing forms for final approval.

RETURN ALL DOCUMENTS TO:

Office of Attorney General Licensing Section 600 E Boulevard Ave, Dept. 125 Bismarck, ND 58505-0040





G	()
	Site License Numb	er
	(Attorney General Use	only)

Full, Legal Name of Gaming Organization North Dakota Association For The Disabled, Inc.

The above organization is hereby authorized to conduct games of chance under the license granted by the Attorney General of the State of North Dakota at the following location

Name of Location Cowboy Jack's			
Street 506 Broadway	city Fargo	ZIP Code 58102	County Cass
Beginning Date(s) Authorized 7/1/20	Ending Date(s) Authorized	6/30/21	Number of twenty-one tables if zero, enter "0";
Specific location where games of chance will be conducted <u>and</u> played at the site (required) Gam	ning will be conducted	ed in the entire ba	r (excluding restrooms)
If conducting Raffle or Poker activity provide date(s) or a	month(s) of event(s) if known		
RESTRICTIONS (City/County Use Only)			
Days of week of gaming operations (if restricted)		Hours of garning (if restric	ted)
ACTIVITY TO BE CONDUCTED Please che	ck all applicable games	to be conducted at si	te (required)
Bingo ELECTRONIC Quick Shot Bingo Raffles ELECTRONIC 50/50 Raffle Pull Tab Jar Pull Tab Dispensing Device ELECTRONIC Pull Tab Device	Club Special Tip Board Seal Board Punchboard Prize Board Prize Board Prize Board	ing Device	Sports Pools Twenty-One Poker Calcuttas Paddlewheels with Tickets Paddlewheel Table
APPROVALS			
Attorney General	**************************************		Date
Signature of City/County Official			Date 5/18/2020
PRINT Name and official position of person signing on be Steve Sprague/City Auditor	ehalf of city/county above		

INSTRUCTIONS:

- 1. City/County-Retain a copy of the Site Authorization for your files.
- 2. City/County-Return the original Site Authorization form to the Organization.
- Organizations Send the original, signed, Site Authorization to the Office of Attorney General with any
 other applicable licensing forms for final approval.

RETURN ALL DOCUMENTS TO:

Office of Attorney General Licensing Section 600 E Boulevard Ave, Dept. 125 Bismarck, ND 58505-0040





	/
ense Numb	er
ieneral Use	Only)

Full, Legal Name of Gaming Organization

North Dakota Association For The Disabled, Inc.

The above organization is hereby authorized to conduct games of chance under the license granted by the Attorney General of the State of North Dakota at the following location

Name of Location Bulldog Tap			
Street 4265 45th St S	city Fargo	ZIP Code 58104	Cass Cass
Beginning Date(s) Authorized 7/1/20	Ending Date(s) Authorized	6/30/21	Number of twenty-one tables if zero, enter "0": 2
Specific location where games of chance will be conducted <u>and</u> played at the site (required) Gan	ning will be conduct	ed in the entire ba	r (excluding restrooms).
If conducting Raffle or Poker activity provide date(s) or	month(s) of event(s) if known		
RESTRICTIONS (City/County Use Only)			
Days of week of gaming operations (if restricted)		Hours of gaming (if restric	ted)
ACTIVITY TO BE CONDUCTED Please che	eck all applicable games	to be conducted at si	te (required)
Blngo ELECTRONIC Quick Shot Bingo Raffles ELECTRONIC 50/50 Raffle Pull Tab Jar Pull Tab Dispensing Device ELECTRONIC Pull Tab Device	Club Special Tip Board Seal Board Punchboard Prize Board Prize Board Dispens	ing Device	Sports Pools Twenty-One Poker Calcuttas Paddlewheels with Tickets Paddlewheel Table
APPROVALS			
Attorney General		- Company of the Comp	Date
Signature of City/County Official			Date 5/18/2020
PRINT Name and official position of person signing on b Steve Sprague/City Auditor	ehalf of city/county above		

INSTRUCTIONS:

- 1. City/County-Retain a copy of the Site Authorization for your files.
- 2. City/County-Return the original Site Authorization form to the Organization.
- 3. Organizations Send the **original**, **signed**, Site Authorization to the <u>Office of Attorney General</u> with any other applicable licensing forms for final approval.

RETURN ALL DOCUMENTS TO:

Office of Attorney General Licensing Section 600 E Boulevard Ave, Dept. 125 Bismarck, ND 58505-0040





G	()
\$	Site License Num	ber
(Atto	rney General Us	se Only)

Full, Legal Name of Gaming Organization North Dakota Association For The Disabled, Inc.

The above organization is hereby authorized to conduct games of chance under the license granted by the Attorney General of the State of North Dakota at the following location

Name of Location O'Kelly's			
Street 3800 Main Ave	^{city} Fargo	ZIP Code 58103	Cass Cass
Beginning Date(s) Authorized 7/1/20	Ending Date(s) Authorized	6/30/21	Number of twenty-one tables if zero, enter "0": 2
Specific location where games of chance will be conducted <u>and</u> played at the site (required) Gami	ing will be conduct	ed in the entire ba	r (excluding restrooms)
If conducting Raffle or Poker activity provide date(s) or m	nonth(s) of event(s) if known		
RESTRICTIONS (City/County Use Only)	W		
Days of week of gaming operations (if restricted)		Hours of gaming (if restrict	ted)
ACTIVITY TO BE CONDUCTED Please che	ck all applicable games	to be conducted at sl	te (required)
Bingo ELECTRONIC Quick Shot Bingo Raffles ELECTRONIC 50/50 Raffle Yull Tab Jar Pull Tab Dispensing Device ELECTRONIC Pull Tab Device	Club Special Tip Board Seal Board Punchboard Prize Board Prize Board Dispens	Ing Device	Sports Pools Twenty-One Poker Calcuttas Paddlewheels with Tickets Paddlewheel Table
APPROVALS			
Attorney General	Telline and the second and the secon		Date
Signature of City/County Official			Date 5/18/2020
PRINT Name and official position of person signing on be Steve Sprague/City Auditor	half of city/county above		

INSTRUCTIONS:

- 1. City/County-Retain a copy of the Site Authorization for your files.
- 2. City/County-Return the original Site Authorization form to the Organization.
- 3. Organizations Send the **original**, **signed**, Site Authorization to the <u>Office of Attorney General</u> with any other applicable licensing forms for final approval.

RETURN ALL DOCUMENTS TO:

Office of Attorney General Licensing Section 600 E Boulevard Ave, Dept. 125 Bismarck, ND 58505-0040





G)
Site License Nur	mber
(Attorney General U	se Only)

Full, Legal Name of Gaming Organization	lorth Dakota Associatic	on For T	he Disabled	, Inc.
---	-------------------------	----------	-------------	--------

The above organization is hereby authorized to conduct games of chance under the license granted by the Attorney General of the State of North Dakota at the following location

Name of Location Shotgun Sally's Ro	ock N Roll Sal		
Street 1515 42nd St S	^{city} Fargo	ZIP Code 58103	Cass
Beginning Date(s) Authorized 7/1/20	Ending Date(s) Authorized	6/30/21	Number of twenty-one tables if zero, enter "0": 2
Specific location where games of chance will be conducted <u>and</u> played at the site (required) Gam	ing will be conducte	ed in the entire ba	r (excluding restrooms).
If conducting Raffle or Poker activity provide date(s) or n	nonth(s) of event(s) if known		
RESTRICTIONS (City/County Use Only)			
Days of week of gaming operations (if restricted)		Hours of gaming (if restrict	led)
ACTIVITY TO BE CONDUCTED Please che	ck all applicable games	to be conducted at si	te (required)
Bingo ELECTRONIC Quick Shot Bingo Raffles ELECTRONIC 50/50 Raffle Pull Tab Jar Pull Tab Dispensing Device ELECTRONIC Pull Tab Device	Club Special Tip Board Seal Board Punchboard Prize Board Prize Board Dispensi	ing Device	Sports Pools Twenty-One Poker Calcuttas Paddlewheels with Tickets Paddlewheel Table
APPROVALS			
Attorney General			Date
Signature of City/County Official			Dete 5/18/2020
PRINT Name and official position of person signing on be	ehalf of city/county above		
Steve Sprague/City Auditor			

INSTRUCTIONS:

- 1. City/County-Retain a copy of the Site Authorization for your files.
- 2. City/County-Return the original Site Authorization form to the Organization.
- Organizations Send the original, signed, Site Authorization to the Office of Attorney General with any
 other applicable licensing forms for final approval.

RETURN ALL DOCUMENTS TO:

Office of Attorney General Licensing Section 600 E Boulevard Ave, Dept. 125 Bismarck, ND 58505-0040





G	()_	
Site Licer	se N	umber	
(Attorney Gei	neral	Use Only)	

Full, Legal Name of Gaming Organization Arr	nerican Gold	Gymnastics	, Inc.
---	--------------	-------------------	--------

The above organization is hereby authorized to conduct games of chance under the license granted by the Attorney General of the State of North Dakota at the following location

Name of Location Sidestreet Grille & Pub			
Street 404 4th Ave N	^{City} Fargo	ZIP Code 58102	County Cass
Beginning Date(s) Authorized 7/1/20	Ending Date(s) Authorized	6/30/21	Number of twenty-one tables if zero, enter "0":
Specific location where games of chance will be conducted <u>and</u> played at the site (required) Gam	es played in the entire bar	, excluding restrooms.	
If conducting Raffle or Poker activity provide date(s) or r	nonth(s) of event(s) if known		
RESTRICTIONS (City/County Use Only)			
Days of week of gaming operations (if restricted)		Hours of gaming (if restrict	ted)
ACTIVITY TO BE CONDUCTED Please che	ck all applicable games	to be conducted at si	te (required)
Bingo ELECTRONIC Quick Shot Bingo Raffles ELECTRONIC 50/50 Raffle Pull Tab Jar Pull Tab Dispensing Device ELECTRONIC Pull Tab Device	Club Special Tip Board Seal Board Punchboard Prize Board Prize Board	ing Device	Sports Pools Twenty-One Poker Calcuttas Paddlewheels with Tickets Paddlewheel Table
APPROVALS			
Attorney General			Date
Signature of City/County Official			Date 5/18/2020
PRINT Name and official position of person signing on be	half of city/county above		
Steve Sprague/City Auditor			

INSTRUCTIONS:

- 1. City/County-Retain a **copy** of the Site Authorization for your files.
- 2. City/County-Return the original Site Authorization form to the Organization.
- 3. Organizations Send the **original**, **signed**, Site Authorization to the <u>Office of Attorney General</u> with any other applicable licensing forms for final approval.

RETURN ALL DOCUMENTS TO:

Office of Attorney General Licensing Section 600 E Boulevard Ave, Dept. 125 Bismarck, ND 58505-0040





G()_
Site License Number
(Attorney General Use Only)

Full, Legal Name of Gaming Organization Am	nerican Gold Gymnastics. I	Inc.
--	----------------------------	------

The above organization is hereby authorized to conduct games of chance under the license granted by the Attorney General of the State of North Dakota at the following location

Name of Location The Box			
Street 1025 38th St SW	City Fargo	ZIP Code 58103	County
Beginning Date(s) Authorized 7/1/20	Ending Date(s) Authorized	6/30/21	Number of twenty-one tables if zero, enter "0": 2
Specific location where games of chance will be conducted and played at the site (required) Game	es played in the entire bar	, excluding restrooms.	
If conducting Raffle or Poker activity provide date(s) or m	onth(s) of event(s) if known	Daily	
RESTRICTIONS (City/County Use Only)			
Days of week of gaming operations (if restricted)		Hours of gaming (if restric	·
ACTIVITY TO BE CONDUCTED Please checomon plants of the conduction	Club Special Tip Board Seal Board Punchboard Prize Board Dispensi		te (required) Sports Pools Twenty-One Poker Calcuttas Paddlewheels with Tickets Paddlewheel Table
APPROVALS			
Attorney General			Date
Signature of City/County Official			Date 5/18/2020
PRINT Name and official position of person signing on beh Steve Sprague/City Auditor	ealf of city/county above		

INSTRUCTIONS:

- 1. City/County-Retain a **copy** of the Site Authorization for your files.
- 2. City/County-Return the original Site Authorization form to the Organization.
- 3. Organizations Send the **original**, **signed**, Site Authorization to the <u>Office of Attorney General</u> with any other applicable licensing forms for final approval.

RETURN ALL DOCUMENTS TO:

Office of Attorney General Licensing Section 600 E Boulevard Ave, Dept. 125 Bismarck, ND 58505-0040





G	
Site License Number	
(Attorney General Use Only)	

Full, Legal Name of Gaming Organization SPECIAL OLYMPICS NORTH DAKOTA

The above organization is hereby authorized to conduct games of chance under the license granted by the Attorney General of the State of North Dakota at the following location

Name of Location ROOTERS BAR			
Street 107 BROADWAY	City FARGO	ZIP Code 58102	County CASS
Beginning Date(s) Authorized 7/1/20	Ending Date(s) Authorize	ed 6/30/21	Number of twenty-one tables if zero, enter "0":
Specific location where games of chance will be conducted <u>and</u> played at the site (required) ENT	IRE BAR EXCEPT RES	STROOMS	
If conducting Raffle or Poker activity provide date(s) or	month(s) of event(s) if know	wn	11-71-11-11-11-11-11-11-11-11-11-11-11-1
RESTRICTIONS (City/County Use Only)			
Days of week of gaming operations (if restricted)		Hours of gaming (if rest	ricted)
ACTIVITY TO BE CONDUCTED Please che	ck all applicable gam	es to be conducted at	site (required)
Bingo ELECTRONIC Quick Shot Bingo Raffles ELECTRONIC 50/50 Raffle Yull Tab Jar Pull Tab Dispensing Device ELECTRONIC Pull Tab Device	Club Special Tip Board Seal Board Punchboard Prize Board Prize Board	nsing Device	Sports Pools Twenty-One Poker Calcuttas Paddlewheels with Tickets Paddlewheel Table
APPROVALS			
Attorney General			Date
Signature of City/County Official			Date 5/18/2020
PRINT Name and official position of person signing on be	half of city/county above		
Steve Sprague/City Auditor			1

INSTRUCTIONS:

- 1. City/County-Retain a copy of the Site Authorization for your files.
- 2. City/County-Return the original Site Authorization form to the Organization.
- 3. Organizations Send the **original**, **signed**, Site Authorization to the <u>Office of Attorney General</u> with any other applicable licensing forms for final approval.

RETURN ALL DOCUMENTS TO:

Office of Attorney General Licensing Section 600 E Boulevard Ave, Dept. 125 Bismarck, ND 58505-0040



APPLICATION FOR A LOCAL PERMIT OR RESTRICTED EVENT PERMIT OFFICE OF ATTORNEY GENERAL SFN 9338 (08/2019)

NOETH S	Application	for:	☑ Local	Permit	*∐ Restri	cted Event	Permit (one event per year)
Name of Nonprofit Org	anization or group of people p	ermit is iss	ued to	ı	Date(s) of Activity	. 1 /		fle, provide drawing date(
PM AW	FM AM Kotary					9/14/20 to 2/7/21		
	the Gaming Operation and Disbursement of Net Income				Title Football - C	/0-5		Phone Number
Business Address	ompsou				city	rair	State	499 - 780 7 Zip Code
	9359				FArgo		NA	58106
Mailing Address (if diffe	erent)			C	City O		State	Zip Code
n = 1	ame(s) will be Conducted				Site Address	. 0		
City 1	Marriott				1635 4 o	ind s	County	· .
targo				1	UD 58	103	CA	955
	pe Conducted: * Poker, Twent Raffle Raffle Board	_		s may be Sport	Conducted only by	a Restricted	Event Per	mit.
DESCRIPTION AND	RETAIL VALUE OF PRIZE	ES TO BE	AWARDED			400		
Game Type	Description of Prize	1	Value of		Game Type	Description	on of Priz	e Retail Value of
Monday	Night foot	bal	1					Prize
1817 GAM	es Day 2	5#	fora					
Book Av	ed have a	ChA						
of Winnin	a \$ 50 eac	has						
WITH \$50	9 50 000	Of C	(III)					
Sunor hou	0 (And \$100	fin	0					
Score-	780							
							Total	(Limit \$40,000 per year) \$9,800.
Intended uses of gami	ng proceeds: Phila	nth	opic					
Dong the arrestant			<u> </u>					
permit and should call th	resently have a state gaming li se Office of Attorney General a	t 1-800-32	[No ∐] Yes 6-9240.	- If "Yes	," the organization is	s not eligible f	or a local p	permit or restricted event
Has the organization or gorganization or gorganization or group do	group received a restricted eve es not qualify for a local permi	ent permit f it or restrict	from any city of ted event pern	r county alt.	for the fiscal year J	uly 1-June 30	? 🔀 No	Yes-If "Yes," the
Has the organization or o	group received a local permit f reviously awarded: \$	rom any cit	tv or county fo	r the fisc	al year July 1-June e total prize limit of	30? 🔲 No \$40,000 per y	Yes	-If "Yes," indicate the
Signature of Organization	or Group's Top Official		Date		Title		ĪR	usiness Phone Number
Tan to	m		5-8-7	-0	chair			01-499 - 7807
-								



TED EVENT PERMIT

5/1

APPLICATION FOR A LOCAL PERMIT OR RESTRICTED EVENT PERMIT OFFICE OF ATTORNEY GENERAL SFN 9338 (08/2019)

	Application	for:	Local Pe	ermit	*[] Restri	icted Event	Permit	(one	e event per year)	
Name of Nonprofit Orga	nization or group of people p	ermit is iss	ued to	T	Date(s) of					provide drawing date(s):	
El Zagal Provost L	Jnit				9/13/202	-	2/31/2020	l or a n	uo,	provide drawing date(s).	
Person Responsible for the Gaming Operation and Disbursement of Net Income								Rueines	Business Phone Number		
Scott Schafer				1111	Chairman (701) 235-7521						
Business Address				_					_		
1329 3rd St. N.				- 1	City			State	- 1	Zip Code	
Mailing Address (if differ	ent)				argo			ND	_	58102-0000	
2 2 1 1000000	1000000			- 1	City			State		Zip Code	
Name of Site Where Gar	me(s) will be Conducted			-	Site Addres						
El Zagal Shrine Te											
City	mpio			_	1429 3rd State	Zip Cod	de	Count			
Fargo				- 1	ND	Zip Cot	ue	County	/		
	Conducted: * Poker, Twent	v-one, and	Paddlewheels m	nav he	Conducte	ad only by	v a Postriotod	Event D	o resolt		
☐ Bingo ☐ F					ts Pool			wenty-o		Paddlewheels *	
DESCRIPTION AND R	RETAIL VALUE OF PRIZE	S TO BE	AWARDED								
Game Type	Description of Prize		Value of rize		Game Ty	pe	Description	on of Pi	ize	Retail Value of Prize	
Vikings Sports brd	\$75/Qtr - \$100		\$325.00							3-1/m×	
									_		
			h								
									_	(Limit \$40,000 per year)	
								Tot	al:	\$ 5,200.00	
									19	5,200.00	
									_		
Intended uses of gamin	g proceeds: El Zagal Pat	ient Tran	sportation Fu	nd							
Does the organization pre	esently have a state gaming li e Office of Attorney General a	cense?	No Yes - If	f "Yes,	," the orga	nization i	s not eligible f	or a loca	ıl peri	mit or restricted event	
organization or group doe	roup received a restricted event s not qualify for a local permi	ent permit f t or restrict	rom any city or co ed event permit.	ounty	for the fisc	cal year J	uly 1-June 30	? 🗶 N	0 🗌	Yes-If "Yes," the	
Has the organization or great total value of all prizes pre	roup received a local permit feviously awarded: \$	rom any cit	y or county for th	e fisca of the	al year Jul e total prize	y 1-June e limit of	30? 🗶 No \$40,000 per y	□ Ye ear.	es-If'	Yes," indicate the	
Signature of Organization of	or Group's Top Official		Date		Title						
11/11	Croup's Top Omolal				1000000					ness Phone Number	
SHOW!			5/8/2020		Chairm	nan			(70	1) 235-7521	



APPLICATION FOR A LOCAL PERMIT OR RESTRICTED EVENT PERMIT

5-15-A

OFFICE OF ATTORNEY GENERAL SFN 9338 (08/2019)

74200	Application	EC	Permit *	☐ Restr	icted Event	Permit (on	e event per year)
	anization or group of people			of Activity			provide drawing date(s):
	lth Fargo Founda		2			*	/11/20
Person Responsible for	the Gaming Operation and D	Disbursement of Net Income	Title	··		Business Ph	
Pam Perl	eber is		Develo	pment A	Issociate		864-8389
Business Address			0.4				Zip Code
	d Ave S		Fa,	0.0		ND	58103
Mailing Address (if diffe	rent)		City	-			Zip Code
Name of Site Where Ga	me(s) will be Conducted		Site Addr	788 788	32nd Ave		
City	HELLIN						
targo			State ND		8103		X 55
Check the Game(s) to b	e Conducted: * Poker, Twee	nty-one, and Paddlewheels	may be Conduc	cted only b	y a Restricted	Event Permit	
Bingo D	Raffle 💹 Raffle Board	Calendar Raffle	Sports Pool	☐ Po	ker* 🔲 T	wenty-one *	Paddlewheels *
DESCRIPTION AND F	RETAIL VALUE OF PRIZ	ES TO BE AWARDED					
Game Type	Description of Prize	Retail Value of Prize	Game 1	Гуре	Description	on of Prize	Retail Value of
Raffleboard	Pellet Grill	\$ 800					A Liby
	7.5						
					-		
Marilla							
						Total:	(Ulmit \$40,000 per year) \$ 800 -
Intended uses of gamin	g proceeds:/00°/-	of proceeds go	o to Esse	ntia He	ealth Farg	o found	ation rojets
Does the organization pre permit and should call the	esently have a state gaming to Office of Attorney General a	license? 📉 No 🔲 Yes - at 1-800-326-9240.	If "Yes," the org	anizatļon is	s not eligible fo	or a local pem	nit or restricted event
Has the organization or go organization or group doe	roup received a restricted ev s not qualify for a local perm	ent permit from any city or o it or restricted event permit.	county for the fis	scal year J	uly 1-June 30?	⁹ ⊠ № □	Yes-If "Yes," the
Has the organization or gr	roup received a local permit aviously awarded: \$	from any city or county for t	ha finani unar li	lly 1-June ze Ilmit of (307 ⊠ No \$40,000 per ye	Yes-If "Year.	Yes," indicate the
ignature of Organization of	or Group's Top Official	Date	Title			Durin	less Phone Number
gnature of Organization of Fam Poule	been	5/12/2	0 Deve	Comer	A Associ		1-364-838





Engineering Department

225 4th Street North Fargo, ND 58102 Phone: 701.241.1545 | Fax: 701.241.8101

Email feng@FargoND.gov www.FargoND.gov

May 11, 2020

Board of City Commissioners City of Fargo 225 4th Street North Fargo, ND 58102

Re: Peggy J. Barnum - Purchase Agreement

Project #FM-19-B

Dear Commissioners:

Enclosed and delivered to the City Commission office for review and approval please find an original Purchase Agreement signed by **Peggy J. Barnum**. Final purchase price has been reached and at this time we are requesting authorization from the Commission to proceed with the purchase. All land acquisition procedures have been followed and the City Engineer's office recommends purchase.

<u>RECOMMENDED MOTION</u>: I/we hereby move to approve and authorize purchase of the property located at 775 Royal Oaks Drive North from **Peggy J. Barnum** in association with Project #FM-19-B and that the Mayor and City Auditor be instructed to execute the Purchase Agreement on behalf of the City of Fargo.

Please return a copy of the signed original.

Respectfully submitted,

Shawn G. Bullinger

Land Acquisition Specialist

C: Jody Bertrand Nancy J. Morris

PURCHASE AGREEMENT

THIS AGREEMENT, made and entered into by and between PEGGY J. BARNUM, the identified owner of the property located 775 Royal Oaks Drive North in Fargo, North Dakota hereinafter "Seller", whether one or more, and the CITY OF FARGO, a North Dakota municipal corporation, hereinafter "City" or "Buyer",

WITNESSETH:

WHEREAS, Seller is the owner of real estate situated in the County of Cass and State of North Dakota described as follows:

Lot Seven (7), Block One (1) of Broadway North First Addition to the City of Fargo, situate in the County of Cass and the State of North Dakota.

Property Address: 775 Royal Oaks Drive North, Fargo, ND

WHEREAS, Owner desires to sell, and the City of Fargo is willing to purchase Owner's property due to its proximity to the river and flood protection logistics; and

WHEREAS, Seller and Buyer have reached an agreement to purchase the property in accordance with the terms herein.

NOW, THEREFORE, in consideration of the mutual covenants, promises and agreements of the parties, it is hereby agreed as follows:

- 1. <u>Subject Matter</u>. The subject matter of this agreement is the real estate described, other buildings located thereon, and all items affixed to the property.
- 2. <u>Purchase Price</u>. The purchase price for the Property is Two Hundred Sixty-Seven Thousand Dollars (\$267,000.00).
- 3. <u>Payment of Purchase Price</u>. The mortgage, if any, as well as any liens or encumbrances, will be paid and Seller shall receive the balance of the purchase price, less any escrow amounts, in cash on the date of closing.
- 4. <u>Abstract</u>. Seller shall furnish Buyer an abstract of title to the subject property and Buyer shall pay for the cost of continuation of said abstract to a recent date. Said abstract must show good and marketable title in Seller free and clear of all liens and encumbrances (other than those that will be handled at closing). City shall pay all costs associated with closing, including deed preparation and recordation.
- 5. <u>Taxes and Utilities</u>. Taxes and installments of special assessments for the year of closing shall be prorated between the parties to the date of closing based upon current total true value as calculated by the County of Cass, ND, as of the date of closing. Prior year taxes and assessments must be paid by Seller in advance of closing.

- 6. <u>Deeds</u>. Seller shall sign warranty deeds prepared by Buyer. Buyer will take title as follows: City of Fargo, North Dakota, a municipal corporation.
- 7. <u>Closing Date and Transfer of Possession</u>. Closing shall take place at a time and date to be agreed by the parties, but not later than August 1, 2020. The City shall take possession of the real estate no later than the last day of the month of closing, unless other arrangements have been made. If City does not take possession on the date of closing, \$1,000 will be required of Seller at closing and retained until such time as the possession of the property is secured by the City in satisfactory condition. Seller agrees the \$1,000 deposit may be forfeited if the property is not delivered in satisfactory condition.

A separate Occupancy Agreement may be entered into between the parties should Seller desire to continue to reside in the dwelling longer than the end of the month of closing. If Seller elects to occupy the premises beyond the end of the month of closing, rent shall be paid to the City in the amount of \$1,000/month beginning on the 1st day of the month following closing. 3% of the purchase price shall be retained until such time Seller vacates the premises.

If Seller vacates the property prior to closing, the end of the month of closing, or prior to the expiration of the time period contained in an Occupancy Agreement, Seller shall immediately notify Buyer so that appropriate measures can be taken to secure the premises.

- 8. Relocation Assistance. Seller may qualify as a "displaced person," as the term is defined under the Uniform Relocation Assistance and Real Property Acquisition Policies of 1970, as amended (42 U.S.C. 4601, et seq.) and under Chapter 54-01.1 of the North Dakota Century Code. The Purchase Price does not include relocation assistance. If the Seller qualifies as a displaced person and is otherwise entitled to relocation assistance, the parties will agree to relocation assistance payments in a separate written agreement.
- 9. <u>Fixtures, Structures and Personal Property</u>. Seller and Buyer agree that the real and personal property affixed to the real estate at the time of closing shall become the Buyer's property without the need for a bill of sale or other conveyance. The parties further agree that all carpeting, light fixtures, window coverings, dishwasher, and other appliances affixed to the property are included in this transaction, unless excepted herein:

Items Identified for Removal by Seller:

drapes in living dining room

- 10. <u>Warranty</u>. Seller provides no express warranties on the subject property. Buyer understands and agrees that the property is a used home and is being purchased "AS IS". Buyer shall make any inspection it deems necessary concerning the condition of said used home.
- 11. <u>Inspection and Photographs</u>. Seller agrees to allow City to enter the Premises for purposes of inspection, including but not limited to asbestos testing and mitigation.

(Signatures on following page.)

DATED this $\frac{1+h}{2}$ day of $\frac{May}{2}$, 2020.	
KRIS WILKENS Notary Public State of North Dakota My Commission Expires Oct. 4, 2023	SELLER: LIVING DAMUN Peggy J. Barhum
DATED this day of, 2020.	
	BUYER:
	City of Fargo, a North Dakota municipal corporation
ATTEST:	Timothy J. Mahoney M.D., Mayor
Steve Sprague, City Auditor	



PUBLIC WORKS PROJECTS EVALUATION COMMITTEE

		Type: Right of	Way Use	Agreen	nent	
Location:	1 8th Street South	Date of Hearing	: 5/11/2	2020		
Routing City Commiss PWPEC File Project File	Date 5/18/2020 X Kristy Schmidt					
	ee reviewed a communication from C equested by Frank Leland Watkins for			dt, regar	ding a	Right of Way Us
	is in disrepair and staff are trying to rior to sidewalk replacement adjac on.					
Staff is recom	nmending approval the Right of Way l	Jse Agreement.				
	by Kent Costin, seconded by Nicole (Vay Use Agreement with Frank Leland		mmittee	voted to	recom	nmend approval c
Concur with the	DED MOTION he recommendations of PWPEC and a ne work at 1 8 th Street South.	approve the Right	of Way U	lse Agre	ement	with Frank Leland
	NANCING INFORMATION: ed source of funding for project:	N/A	 8			Vas. Na
Agreement fo	eets City policy for payment of delinquer payment of specials required of dev lit required (per policy approved 5-28-	eloper				Yes No N/A N/A N/A
COMMITTEE		Prese	nt	Yes	No	Unanimous
Steve Dirkser Bruce Grubb, Ben Dow, Dire Steve Spragu Brenda Derrig Kent Costin, F	field, Director of Planning	ব ব ব ব ব		V		
ATTEST:			a E. Derri ngineer	g, P.E.		
C: Kristi	Olson		5			

Right of Way Use Agreement

This Agreement, made and entered into between Frank Leland Watkins, Owner, and the City of Fargo, a North Dakota municipal corporation ("City"), is for the purpose of providing Owner use of the Public Right of Way ("PROW") adjacent to Owner's property located in Fargo, North Dakota (the "Property"), described below.

For good and valuable consideration hereby acknowledged, the parties agree as follows:

- 1. Owner holds all right, title and interest in the Property, specifically:
 - Lots 1 and 2, Block 8, Aldrich Subdivision Addition, City of Fargo, Cass County, North Dakota,
 - All of the foregoing is located in the City of Fargo, Cass County, North Dakota.
- 2. Owner shall be permitted use of PROW in such a manner as described in attached Exhibit A, as modified from time to time by written agreement of the parties hereto. Specifically, Owner shall be permitted to exercise control over the PROW adjacent to the intended construction activity on the Property, under certain terms and conditions as stated herein. Owner shall be responsible for ensuring all construction in the PROW complies with all City Construction Standards and Specifications, which can be found at: https://fargond.gov/city-government/departments/engineering/design-construction/construction-specifications

All barricades and traffic control measures shall comply with the latest edition of the Manual on Uniform Traffic Control Devices, which can be found at: http://mutcd.fhwa.dot.gov/pdfs/2009/pdf_index.htm

- 3. Sidewalk traffic control plans must be received by City at least 2 days in advance of such intended closure or modification of sidewalks. Owner shall provide City Engineering a traffic control plan in advance of use. All closures must be approved by City at least 2 days in advance of such intended sidewalk closure. Timing of sidewalk use must be approved by the City.
- 4. Owner may utilize said portion of PROW if use of PROW does not obstruct North Dakota Department of Transportation reconstruction of Main Avenue project. City will help facilitate the use of PROW within the NDDOT work zone with NDDOT.
- 5. Should NDDOT deny use of PROW or a change order for Owner's use has unacceptable costs this right of this way use agreement will be voided.
- 6. Owner may utilize 5 feet of the PROW adjacent to the Property only for temporary use until June 30th 2020 as described in Exhibit A. Any request for extension must be made at least 30 days prior to the expiration of this Agreement in order to allow City adequate time to consider the request.
- 7. Owner may utilize said portion of PROW only for the temporary closure of sidewalk on the west side of 8th Street South adjacent to Owner's property for use during concrete delivery. Temporary closure of sidewalk shall be limited to 4 hours and shall not exceed 15 occurrences.
- 8. Owner may utilize said portion of PROW only for the temporary redirection of pedestrian travel on the west side of 8th Street South adjacent to Owner's property.
- 9. Owner shall be solely responsible for the condition of the pedestrian travel path. Owner shall keep the pedestrian travel path free of debris, ensuring a five foot (5') unobstructed path for the duration of the construction. Pedestrian travel path will be in accordance with Exhibit A, construction site logistics plan. Owner shall address public safety concerns that may intermittently result due to activities in close proximity to the pedestrian travel path by temporarily closing or modifying the pedestrian travel path, with notice and City approval at least two (2) days prior to such proposed closure or alteration.
- 10. Owner shall be responsible for providing appropriate lighting to alert and protect the traveling public, and is further responsible for the general cleanliness and appearance of the site. Owner is solely responsible for site security, and is responsible for securing the PROW at all times.
- 11. Owner must remedy any unsafe or unsatisfactory condition due to the use of the PROW, as determined by City in its sole discretion. If concerns persist, and no remedy can be agreed upon, City may require Owner to vacate the PROW use permitted herein and return the sidewalk to City control.

- 12. Owner will, during any use of City PROW, use due care to protect City streets, utilities and all other public property and private utilities occupying the PROW.
- 13. At its discretion, City may terminate this Agreement should it view the public infrastructure or public health to be at a greater risk than is acceptable to the City. City shall give Owner five (5) days' notice to vacate the right of way if such condition is found to exist. However, in the event of an emergency, as determined in the sole discretion of City, City may immediately terminate Owner's use of the public right of way and direct Owner to restore the right of way to the City's control.
- 14. Notices required by this Agreement shall be given as follows:

As to the Owner

As to the City:

Frank Leland Watkins

City of Fargo Engineering attn.: Kristy Schmidt

feng@fargond.gov

11 8th St S Fargo, ND 58103 (701)-237-6251 225 4th St N Fargo, ND 58102 (701)-241-1545

- 15. Owner agrees to hold the City harmless against any and all expenses, demands, claims or losses of any kind that may be sustained by City, its officers, agents and employees, its property, streets, sidewalks, or any other municipal improvements by reason of the use of the PROW. Owner agrees to secure liability insurance for at least \$500,000, and name City as an additional insured on such policy. Owner shall provide a Certificate of Insurance evidencing the City's insured status in advance of any construction activity in the right of way.
- 16. It is understood and agreed by and between the parties that this Agreement is given subject to any limitation on the authority of City to grant such permission, which may now or hereafter exist.
- 17. This Agreement will be construed and enforced in accordance with North Dakota law. The parties agree any litigation arising out of this Agreement will be venued in District Court in Cass County, North Dakota, and the parties waive any objection to personal jurisdiction.
- 18. The failure or delay of City to insist on the performance of any of the terms of this Agreement, or the waiver of any breach of any of the terms of this Agreement, will not be construed as a waiver of those terms, and those terms will continue and remain in full force and effect as if no forbearance or waiver had occurred and will not affect the validity of this Agreement, or the right of the City to enforce each and every term of this Agreement.

- 19. If any court of competent jurisdiction finds any provision or part of this Agreement is invalid, illegal, or unenforceable, that portion will be deemed severed from this Agreement, and all remaining terms and provisions of this Agreement will remain binding and enforceable, and the parties' obligations under this Agreement will remain binding and enforceable.
- 20. This Agreement, together with any related documents, as well as any amendments to those agreements and documents, constitutes the entire agreement between the parties regarding the matters described in this Agreement.
- 21. Any modifications or amendments of this Agreement must be in writing and signed by both parties to this Agreement.
- 22. It is specifically agreed between the parties that this Right of Way Use Agreement may be recorded.
- 23. This Right of Way Use Agreement shall be binding on the parties' successors and assigns, and may not be transferred or assigned without the prior written consent of the parties hereto.
- 24. Owner understands and agrees that the signature by the City Engineer is contingent upon approval from the Board of City Commissioners.

(Remainder of Page Intentionally Left Blank)

Dated this 14 day of May	_, 2020.
	Frank Leland Watkins, Owner Stand Seland Watherns
STATE OF NORTH DAKOTA) ss:	
COUNTY OF CASS)	
On this 14 day of May Leland Watkins, that is described in, and the acknowledged to me that such owner execu-	
(SEAL)	Michell R Vary
MICHELLE R. VANYO Notary Public State of North Dakota My Commission Expires Oct. 26, 2021	

	Dr. Timothy J. Mahoney M.D., Mayor
ATTEST	
Steve Sprague, City Auditor	
STATE OF NORTH DAKOTA)
) ss.
COUNTY OF CASS)
and state, personally appeared TIMO	, 2020, before me, a notary public in and for said county DTHY J. MAHONEY, M.D. and STEVEN SPRAGUE, to Auditor, respectively, of the City of Fargo, Cass County,
North Dakota, the municipal corpora	ation described in and that executed the within and foregoing that said municipal corporation executed the same.
	v.
	Notary Public Cass County, ND
(SEAL)	My Commission expires:
	This document was prepared by:
	Nancy J. Morris Assistant City Attorney
	Erik R. Johnson & Associates, Ltd. 505 North Broadway, Suite 206
	Fargo, ND 58102 701-280-1901
	NMorris@lawfargo.com

PUBLIC WORKS PROJECTS EVALUATION COMMITTEE



Type: LOMR Payment Agreement

Location:

Citywide

Date of Hearing:

5/11/2020

Routing

City Commission PWPEC File <u>Date</u> 5/18/2020

X Jason Leonard

Project File

The Committee reviewed a communication from Civil Engineer, Jason Leonard, regarding a LOMR Payment Agreement for future LOMR Infrastructure requests incorporated into the City of Fargo Improvement Project.

Effective January 1, 2020, the current 2020 Fargo Infrastructure Funding Policy state the following revisions to the LOMR (Letter of Map Revisions) requirements; LOMR to be completed prior to Improvement Project or as part of Improvement Project. All costs for LOMR shall be paid for by Developer. No LOMR costs will be special assessed.

The LOMR Payment Agreement is to be used for all LOMR requested to be part of the City of Fargo Improvement Projects.

Staff is recommending approval.

On a motion by Kent Costin, seconded by Steve Sprague, the Committee voted to recommend approval of the LOMR Payment Agreement as amended to include a deposit of the full amount in lieu of a letter of credit and monthly payments.

RECOMMENDED MOTION

Concur with the recommendations of PWPEC and approve the LOMR Payment Agreement to be used for future LOMR infrastructure requests incorporated into the City of Fargo Improvement Project.

N/A

PROJECT FINANCING INFORMATIO	<u>N:</u>
------------------------------	-----------

Recommended source of funding for project:

Developer meets City policy for payment of delinquent specials
Agreement for payment of specials required of developer
Letter of Credit required (per policy approved 5-28-13)

Yes	No	
N/	Ά	
N/A		
N/	'A	

COMMITTEE

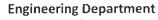
Tim Mahoney, Mayor
Nicole Crutchfield, Director of Planning
Steve Dirksen, Fire Chief
Bruce Grubb, City Administrator
Ben Dow, Director of Operations
Steve Sprague, City Auditor
Brenda Derrig, City Engineer
Kent Costin, Finance Director

ATTEST:

Present	Yes	No	Unanimous
			₩.
V	V		
₽ V	V]	
V	V	Г	
□ □	V	Γ.	
₩.	V	Ţ	
V	V	Г	
V	V	T	
F	V	T	

Brenda E. Derrig, P.E.

City Engineer





225 4th Street North Fargo, ND 58102

Phone: 701.241.1545 | Fax: 701.241.8101 Email feng@FargoND.gov

www.FargoND.gov

Memorandum

To:

Members of PWPEC

From:

Jason Leonard, Civil Engineer II

Date:

May 7, 2020

Re:

LOMR Payment Agreement

Background:

Effective January, 1st 2020, the current 2020 Fargo Infrastructure Funding Policy state the following revisions to the LOMR (Letter of Map Revisions) requirements; LOMR to be completed prior to Improvement Project or as part of Improvement Project. All cost for LOMR shall be paid for by Developer. No LOMR costs will be special assessed.

To accommodate the 2020 Fargo Infrastructure Funding Policy staff has assembled a LOMR payment agreement for all LOMR requested to be part of the City of Fargo Improvement Project.

Recommended Motion:

Approve the LOMR Payment Agreement for future LOMR infrastructure requests incorporated into the City of Fargo Improvement Project.

Attachments

C: Brenda Derrig

LOMR Payment Agreement

("City") and _______, a North Dakota _____("Developer").

THIS AGREEMENT, by and between City of Fargo, a North Dakota Municipal Corporation

WHEREAS, Developer is developing in the City; and	(name of property), located
WHEREAS, Developer has retained the services of a pr state of North Dakota to design, engineer and develop a Letter of the Property; and	_
WHEREAS, City is constructing City infrastructure development, including but not limited to water, sewer, streets, and	-
WHEREAS, Developer seeks to have the LOMR inclucontracted by the City for the City infrastructure; and	ided in the contract to be bid and
WHEREAS, City Special Assessment Policy specifically work to be completed for a new development may not be special a City project; and	, 1
WHEREAS, City is willing to include the LOMR work terms and conditions.	in its City contract under certain
NOW, THEREFORE, for good and valuable considered Developer and City agree as follows:	sideration hereby acknowledged,

LOMR work to be completed on the Property. A 4% oversight fee of the LOMR contract amount will

Dakota to design, develop and engineer the LOMR plan for the Property ("LOMR Engineer"), to be

1

be charged by the City of Fargo.

included in the bid specifications for the City Infrastructure.

Construction Contract to be bid by City for the City Infrastructure.

Developer understands and agrees it is responsible for all costs associated with the

Developer shall contract directly with a licensed professional engineer in North

City shall include the Developer's Engineer's LOMR design specifications in the

- 4. Developer's LOMR Engineer shall be responsible for acceptance of the LOMR work completed by City's contractor.
- 5. Developer shall deposit the amount of the Engineer's Estimate for the LOMR work with the City at a time to be determined at the discretion of the City Engineer, but not later than Notice of Award.
- 6. City shall provide monthly billing reports for the LOMR work completed in accordance with the contract specifications.
- 7. City shall withdraw from the Developer's deposit the amount of the monthly report at the time the report is provided to the Developer.
- 8. City will provide a final billing statement at the completion and acceptance of the LOMR work.
- 9. City shall withdraw from the Developer Deposit the full cost of all LOMR work. Any balance in the Deposit amount will be promptly returned to the Developer. Any shortage at the time of final billing statement shall be paid by Developer to City not more than 30 days from the date of the final billing statement. Failure to make timely payment of the contracted LOMR work shall be cause for denial of any and all building permits in the Development.
- 10. The failure or delay of either party to insist on the timely performance of any of the terms of this Easement, or the waiver of any particular breach of any of the terms of this Easement, at any time, will not be construed as a continuing waiver of those terms or any subsequent breach, and all terms will continue and remain in full force and effect as if no forbearance or waiver had occurred.
- 11. This Agreement will be construed and enforced in accordance with North Dakota law.
 - 12. This Agreement will be construed as if prepared by both parties.
- 13. If any court of competent jurisdiction finds any provision or part of this Agreement is invalid, illegal, or unenforceable, that portion will be deemed severed from this Agreement, and all remaining terms and provisions of this Agreement will remain binding and enforceable; the parties will reconvene negotiations to arrive, in good faith, at an agreement as to matters remaining undetermined as a result of any finding by a court of competent jurisdiction that any provision or part of this Agreement is invalid, illegal, or unenforceable.
- 14. This Agreement, together with any amendments, constitutes the entire agreement between the parties regarding the matters described in this Agreement, and this Agreement supersedes all other previous oral or written agreements between the parties.
- 15. Neither party may transfer or assign this Agreement, or any rights or obligations under this Agreement, without the express written consent of the other party.
- 16. The covenants, terms, conditions, provisions, and undertakings in this Easement, or in any amendment, will be binding upon the parties' heirs, successors, and permitted assigns.

Page 39

17. Any modifications o by the City and the Developer.	r amendments o	of this Agreement must be in writing and signed
DATED this day of	, 2020.	
		Developer:
STATE OF NORTH DAKOTA)) ss.	
COUNTY OF CASS)	
state, personally appeared	, to and who execut	e me, a notary public in and for said county and me known to be the of ed the within and foregoing instrument, and
(SEAI)		Notare Dublic
(SEAL)		Notary Public

DATED this day of	, 2020.
	CITY OF FARGO, a North Dakota a municipal corporation,
ATTEST:	Dr. Timothy J. Mahoney, M.D., Mayor
Steven Sprague, City Auditor	
STATE OF NORTH DAKOTA COUNTY OF CASS)) ss.)
county and state, personally appears known to be the Mayor and City Au	, 2020, before me, a notary public in and for said ed Timothy J. Mahoney, M.D. , and Steven Sprague , to me uditor, respectively, of the City of Fargo, a North Dakota and that executed the within and foregoing instrument, and corporation executed the same.
(SEAL)	Notary Public Cass County, ND

COVER SHEET CITY OF FARGO PROJECTS



This sheet must be completed and turned in with <u>all</u> City of Fargo projects. <u>NO</u> items will be accepted by either the City Commission Office or the City Auditor's Office without this cover sheet attached and properly filled out.

Exact, full name of Project as it will appear in the Contract:

SITE DRAINAGE IMPROVEMENTS

Project N	oBP-00-57	r			
	Call for Bids	May 18	, <u>2020</u>		
	Advertise Dates	May 25, June 1 & 8	, <u>2020</u>		
	Bid Opening Date	June 24	, <u>2020</u>		
	Substantial Completion Date	September 1	, <u>2020</u>		
	Final Completion Date	October 1	, <u>2020</u>		
<u>N/A</u>	PWPEC Report (Attach Copy)	(Included in City Building Project Fund (4	02))		
X	Engineer's Report (Attach Cop	y)			
X Direct City Auditor to Advertise for Bids					
X Bid Quantities (Attach Copy for Auditor's Office Only)					
<u>N/A</u>	Notice to Property Owners (Da	an Eberhardt)			
Project E	ngineer <u>Scott Olson</u>				
Phone No	o. (701) 476-662	28			
		City projects. The additional items listed f a project is to be special assessed:	below		
N/A	Create District (Attach Copy of	Legal Description)			
N/A	N/A Order Plans & Specifications				
N/A	N/A Approve Plans & Specifications				
N/A	Adopt Resolution of Necessity				
N/A	Approve Escrow Agreement (A	Attach Copy for Commission Office Only)			
N/A	Assessment Map (Attach Copy	y for Auditor's Office Only)			

ENGINEER'S REPORT

SITE DRAINAGE IMPROVEMENTS

PROJECT NO. BP-00-57

Nature & Scope

This building project is for re-grading of the north parking lot of the Cass County Public Health Building in Fargo, ND.

<u>Purpose</u>

Improve drainage of storm water run-off on the north side parking lot of the Cass County Public Health Building. Project includes installation of storm sewer and asphalt paving.

Feasibility

The estimated project cost is \$268,321.03.

Estimated Project Cost:

\$ 268,321.03

Funding:

City of Fargo – City Building Projects Fund (402)

We believe this project to be cost effective.

Tom Knakmuhs, P.E. Assistant City Engineer



CITY OF FARGO GENERAL FUND - BUDGET TO ACTUAL THROUGH APRIL 2020 (UNAUDITED)

	()	2020 BUDGET		2020 ACTUAL		VARIANCE
REVENUES:						
Taxes	\$	28,322,817	\$	28,433,747	\$	110,930
Licenses & Permits	Ψ.	1,163,792	*	1,303,012	*	139,220
Fines & Traffic Tickets		664,902		524,801		(140,101)
Intergovernmental Revenue		4,994,951		3,997,898		(997,053)
Charges for Services		3,244,824		2,652,413		(592,411)
Interest		1,183,328		1,157,768		(25,560)
Miscellaneous Revenue		502,832		159,298		(343,534)
Transfers In		4,803,328		4,469,222		(334,106)
Total Revenues	\$	44,880,774	\$	42,698,159	\$	(2,182,615)
EXPENDITURES:			_			
City Administrator	\$	3,240,816	\$	2,969,938	\$	270,878
Finance		2,366,400		1,965,263		401,137
Planning & Development		1,359,039		1,302,692		56,347
Transit		2,645,785		2,333,783		312,002
Public Works		5,455,051		6,158,320		(703,269)
Fire Department		3,945,090		3,735,960		209,130
Police		6,717,020		6,590,168		126,852
Health		3,526,977		3,467,992		58,985
Library		1,469,261		1,412,488		56,773
Commission		231,740		224,291		7,449
Civic Center		133,615		173,028		(39,413)
Social Services		134,456		111,181		23,275
Capital Outlay		323,435		106,810		216,625
Vehicle Replacement/IT		107,164		97,195		9,969
Contingency		(524,376)		(1,911)		(522,465)
Transfers Out	-	3,391,861		2,696,308		695,553
Total Expenditures	\$	34,523,334	\$	33,343,506	\$	1,179,828
Excess of Revenue Over (Under) Expenditures	\$	10,357,440	\$	9,354,653	\$	(1,002,787)

Fargo Fire Department



MEMORANDUM

TO:

BOARD OF CITY COMMISSIONERS

FROM:

FIRE CHIEF STEVE DIRKSEN

DATE:

MAY 13, 2020

SUBJECT: EXTENSION OF FMLA FOR FIREFIGHTER

On March 5, 2020 Firefighter Nick Mitchell underwent surgery for an injury not related to his position with the Fargo Fire Department. The recovery time for this injury is extending longer than originally anticipated. Firefighter Mitchell used six (6) weeks of FMLA leave last year for another qualifying event.

On April 14, 2020 Firefighter Mitchell exhausted his 12 weeks of FMLA allowed in a 12 month period. Prior to that date Firefighter Mitchell requested an extension of his FMLA leave. He was sent a letter April 1 that informed him I was granting a 30 day extension of his FMLA Leave until May 14, 2020.

On May 6, 2020 I received a request from Firefighter Mitchell to extend his FMLA Leave for an additional 90 days. City of Fargo policy requires that the Fargo City Commission approve any additional requests for FMLA Leave beyond what has already been granted.

This will be retroactive to May 14, 2020 and extend until August 12, 2020. This period could be shortened provided Firefighter Mitchell is cleared to return to work by his physician.

Recommended motion: Approve a 90 day extension of FMLA leave for Firefighter Nick Mitchell.

From: Firefighter Nick Mitchell

Date: 6 May 2020

Re: FMLA Extension Request

Dear members of the Fargo City Commission,

My name is Nick Mitchell and I have been an employee for the fire department for almost nine years. I had a knee surgery from a non-work-related injury on 5 March 2020. That surgery resulted in an unforeseen long recovery time. I have been on FMLA since the day of my operation. I am recovering well, but due to not being cleared to ride a fire apparatus yet, I have had to request an extension from Fire Chief Dirksen, which he graciously granted through 14 May 2020. I am now writing to you to make a formal request to extend my leave an additional ninety (90) days.

I am asking for that duration due to the unknown nature of when I will be physically fit enough from my recovery to ride a fire apparatus. Currently, there are no positions needed for me to work a transitional duty spot, although my doctor has cleared me to work within the confines of what might be needed. Due to the often intense nature of the work we do, I was told to not return to full duty until my doctor has decided I am at 100%. Until I have recovered enough to resume my duties within the fire department, I was requested to remain on leave past my current FMLA expiration date by Chief Dirksen. I humbly ask for your approval to extend my leave another ninety days to allow me to keep my position within the department until I can return in any capacity. I have the appropriate amounts of sick leave and vacation built up to accommodate such a large amount of time, if you deem it necessary. I appreciate both the fire department's and the city's accommodation in my FMLA process during this confusing time. Thank you for your consideration in this matter.

Very respectfully,

Nick Mitchell



Fargo Cass Public Health

1240 25th Street South Fargo, ND 58103-2367

Phone: 701.241.1360 | Fax: 701.241.1366 www.FargoCassPublicHealth.com





MEMORANDUM

TO:

BOARD OF CITY COMMISSIONERS

FROM:

DESI FLEMING

DIRECTOR OF PUBLIC HEALTH

DATE:

MAY 13, 2020

RE:

SERVICE AGREEMENT FOR A SHELTER MANAGER

BETWEEN NORTH DAKOTA DEPARTMENT OF EMERGENCY SERVICES AND NORTH DAKOTA DEPARTMENT OF HUMAN SERVICES AND FARGO CASS PUBLIC HEALTH FOR A TOTAL

NOT TO EXCEED \$26,000

The service agreement is between ND Department of Emergency Services/ND Department of Human Services and Fargo Cass Public Health to provide funding for a COVID-19 Shelter Manager. The total funds not to exceed \$26,000.

If you have any questions, please contact me at 241-1380.

Suggested Motion: Move to approve memorandum of understanding between Sanford Medical Center, Fargo and Fargo Cass Public Health

DF/IIs Enclosure

SERVICE AGREEMENT FOR SHELTER MANAGER

The state of North Dakota, acting through its North Dakota Department of Emergency Services and North Dakota Department of Human Services (State), has determined the services identified in the Scope of Service paragraph below should be purchased.

FARGO CASS PUBLIC HEALTH (Vendor), 1240 25th ST S, FARGO ND, proposes to provide those services.

State and Vendor therefore enter into the following:

TERM OF THE AGREEMENT.

This Agreement runs from April 15, 2020 through May 10, 2020. This Agreement will not automatically renew.

2. SCOPE OF SERVICE

Vendor shall provide COVID-19 Homeless Shelter Manager to manage the day-to-day operations of the shelter.

The Homeless Shelter Manager duties and responsibilities include the following:

- a. Consistent coverage for assigned shifts working within the team and independently to complete all shift tasks.
- b. Monitor and supervise shelter and resident affairs, assists residence of the shelter with needs and questions, and maintain shelter order.
- c. Receive new residence, ensure intake processes are completed, and provide orientation for new residence as needed.
- d. Enforce shelter policies and follow staff policies and procedures.
- e. Perform general administrative functions, such as responding to inquiries in a professional manner. Provide appropriate information and referrals for those who need other resources.
- f. Monitor the activities of clients to ensure the safety of clients and staff.
- g. Help clients resolve any issues as they may arise.
- h. Provide crisis intervention as needed, including determining when it is necessary to involve other staff, administration, or the authorities.
- i. Check in staff coming from other providers, including case managers, nurses, meal providers, etc.
- j. Ensure staff coming from other providers have brought the appropriate PPE for their work.

3. COMPENSATION

a. <u>Payment</u>

State, upon receipt and approval of SFN 1763 Request for Reimbursement or other form required by State, shall pay Vendor \$1,000 per day per location (full

24-hour service) for providing Homeless Shelter Manager. Total payment under this Agreement may not exceed \$26,000 per shelter. Vendor shall submit its request for reimbursement to State weekly. Vendor shall submit its final payment request to State no later than 30 days after the expiration or termination of this Agreement. Payment will only be made when there are residents at a hotel location as arranged by State. No payment will be made for days there are no residents.

b. Payment of Taxes by State

State is not responsible for and will not pay local, state, or federal taxes. State sales tax exemption number is E-2001. State will furnish certificates of exemption upon request by the Vender.

c. Purchasing Card

State may make a payment using a government credit card. Vender will accept a government credit card without passing the processing fees for the government credit card back to State.

4. TERMINATION

a. Termination by Mutual Agreement or Notice

This Agreement may be terminated at any time by mutual consent of both parties executed in writing, or upon 14 days written notice by either party, with or without cause.

b. Early Termination in the Public Interest

State is entering into this Agreement for the purpose of carrying out the public policy of the state of North Dakota, as determined by its Governor, Legislative Assembly, and Courts. If this Agreement ceases to further the public policy of the state of North Dakota, State, in its sole discretion, by written notice to Vendor, may terminate this Agreement in whole or in part.

c. Termination for Lack of Funding or Authority

State may terminate the whole or any part of this Agreement, effective upon delivery of written notice to Vendor or on any later date stated in the notice, under any of the following conditions:

- 1) If funding from federal, state, or other sources is not obtained and continued at levels sufficient to allow for purchase of the services or supplies in the indicated quantities or term.
- 2) If federal or state laws or rules are modified or interpreted in a way that the services are no longer allowable or appropriate for purchase under this Agreement or are no longer eligible for the funding proposed for payments authorized by this Agreement.

3) If any license, permit, or certificate required by law or rule, or by the terms of this Agreement, is for any reason denied, revoked, suspended, or not renewed.

Termination of this Agreement under this subsection is without prejudice to any obligations or liabilities of either party already accrued prior to termination.

d. Termination for Cause

State may terminate this Agreement effective upon delivery of written notice to Vendor, or any later date stated in the notice:

- 1) If Vendor fails to provide services required by this Agreement within the time specified or any extension agreed to by State; or
- 2) If Vendor fails to perform any of the other provisions of this Agreement, or so fails to pursue the work as to endanger performance of this Agreement in accordance with its terms.

The rights and remedies of State provided in this section are not exclusive and are in addition to any other rights and remedies provided by law or under this Agreement.

5. NONPERFORMANCE

Failure by Vendor to perform the terms of this Agreement constitutes a breach of contract and will result in the termination of the Agreement. If a breach by Vendor renders the Agreement impossible of performance by Vendor and is caused by circumstances beyond the control of Vendor, and through no fault of Vendor, the Agreement will be terminated and State may set off, against any liability or obligations owed to Vendor under this Agreement or otherwise, any amounts paid for individual items of work which are incomplete at the time of the breach.

6. FORCE MAJEURE

Vendor shall not be held responsible for delay or default caused by fire, flood, riot, acts of God, or war if the event is beyond Vendor's reasonable control, and Vendor gives notice to State immediately upon occurrence of the event that caused, or is reasonably expected to cause, the delay or default.

7. <u>VENDOR'S UNDERSTANDING OF TERM OF FUNDING</u>

Vendor understands that this Agreement is a one-time agreement, and acknowledges that it has received no assurances that this Agreement may be extended beyond its expiration date.

8. VENDOR ASSURANCES

This Agreement will be construed according to the laws of the state of North Dakota. In connection with furnishing supplies or performing work under this

Agreement, persons who contract with or receive funds to provide services to State are obligated and agree to comply with all local, state, and federal laws, regulations, and executive orders related to the performance of this Agreement, including the following: Fair Labor Standards Act, Equal Pay Act of 1963, Titles VI and VII of the Civil Rights Act of 1964, the Age Discrimination in Employment Act of 1967, the North Dakota Human Rights Act, the Comprehensive Alcohol Abuse and Alcoholism Prevention, Treatment, and Rehabilitation Act of 1970, the Drug Abuse Prevention, Treatment, and Rehabilitation Act of 1970, Section 504 of the Rehabilitation Act of 1973, the Age Discrimination Act of 1975, the Drug-Free Workplace Act of 1988, the Americans with Disabilities Act of 1990, Alcohol, Drug Abuse, and Mental Health Administration Reorganization Act of 1992, and the Pro-Children Act of 1994.

By signing this Agreement Vendor certifies that neither Vendor, Subcontractor, nor their principals are presently debarred, declared ineligible, or voluntarily excluded from participation in transactions with the state or federal government by any department or agency of the state or federal government.

Vendor must be an approved vendor with the Office of Management and Budget within the state of North Dakota as required by North Dakota Century Code § 54-44.4-09.

9. AUTHORITY TO CONTRACT

Vendor may subcontract with qualified vendors of services, provided that any subcontract acknowledges the binding nature of this Agreement, and incorporates this Agreement, together with its attachments, as appropriate. Vendor is solely responsible for the performance of any subcontractor. Vendor may not contract for or on behalf of or incur obligations on behalf of State. Vendor may not assign or otherwise transfer or delegate any right or duty without State's express written consent.

10. INDEPENDENT ENTITY

Vendor is an independent entity under this Agreement. Vendor, its employees, agents, or representatives are not employees of State for any purpose, including the application of the Social Security Act, the Fair Labor Standards Act, the Federal Insurance Contribution Act, the Federal Unemployment Act, the North Dakota Unemployment Compensation Law, and the North Dakota Workforce Safety and Insurance Act. No part of this Agreement may be construed to represent the creation of an employer/employee relationship between State and Vendor. Vendor retains sole and absolute discretion in the manner and means of carrying out Vendor's activities and responsibilities under this Agreement, except to the extent specified in this Agreement.

11. INDEMNITY

Vendor agrees to defend, indemnify, and hold harmless the state of North Dakota, its agencies, officers, and employees (State), from and against claims based on the vicarious liability of the State or its agents, but not against claims based on the State's contributory negligence, comparative and/or contributory negligence or

fault, sole negligence, or intentional misconduct. The legal defense provided by Vendor to the State under this provision must be free of any conflicts of interest, even if retention of separate legal counsel for the State is necessary. Vendor also agrees to defend, indemnify, and hold the State harmless for all costs, expenses, and attorneys' fees incurred if the State prevails in an action against Vendor in establishing and litigating the indemnification coverage provided herein. This obligation shall continue after the termination of this Agreement.

12. INSURANCE

- a. Vendor shall secure and keep in force during the term of this Agreement and Vendor shall require all subcontractors, prior to commencement of an agreement between Vendor and the subcontractor, to secure and keep in force during the term of this Agreement, from insurance companies, government selfinsurance pools, or government self-retention funds, authorized to do business in North Dakota, the following insurance coverages:
 - Commercial general liability, including premises or operations, contractual, and products or completed operations coverages (if applicable), with a minimum liability limit of \$1,000,000 per occurrence.
 - 2) Automobile liability, including Owned (if any), Hired, and Non-Owned automobiles, with minimum liability limits of \$250,000 per person and \$1,000,000 per occurrence.
 - 3) Workers compensation coverage meeting all statutory requirements. The policy shall provide coverage for all states of operation that apply to the performance of this Agreement.
 - 4) Employer's liability or "stop gap" insurance of not less than \$1,000,000 as an endorsement on the workers compensation or commercial general liability insurance.
- b. The insurance coverages listed above must meet the following additional requirements:
 - 1) Any deductible or self-insured retention amount or other similar obligation under the policies shall be the sole responsibility of the Vendor.
 - 2) This insurance may be in policy or policies of insurance, primary and excess, including the so-called umbrella or catastrophe form and must be placed with insurers rated "A-" or better by A.M. Best Company, Inc., provided any excess policy follows form for coverage. Less than an "A-" rating must be approved by the State. The policies shall be in form and terms approved by the State.
 - 3) The duty to defend, indemnify, and hold harmless the State under this Agreement shall not be limited by the insurance required in this Agreement.
 - 4) The state of North Dakota and its agencies, officers, and employees (State) shall be endorsed on the commercial general liability policy, including any excess policies (to the extent applicable), as additional insured. The State shall have all the benefits, rights, and coverages of an additional insured under these policies.
 - 5) The insurance required in this Agreement, through a policy or endorsement, shall include:

- a) a "Waiver of Subrogation" waiving any right to recovery the insurance company may have against the State;
- b) a provision that the policy and endorsements may not be canceled or modified without 30 days' prior written notice to the undersigned State representative; and
- c) a provision that any attorney who represents the State under this policy must first qualify as and be appointed by the North Dakota Attorney General as a Special Assistant Attorney General as required under North Dakota Century Code § 54-12-08.
- 6) Vendor shall furnish a certificate of insurance to the undersigned State representative prior to commencement of this Agreement. A renewal certificate will be provided 10 days prior to coverage expiration. An updated, current certificate of insurance shall be provided in the event of any change to a policy. All endorsements shall be provided as soon as practicable.
- 7) Failure to provide insurance as required in this Agreement is a material breach of contract entitling the State to terminate this Agreement immediately.

13. NOTICE

Any notice or other communication required under this Agreement must be given by registered or certified mail and is complete on the date mailed when addressed to the parties at the following addresses:

Fargo Cass Public Health 1240 25th St South Fargo, ND 58103

ND Dept. of Emergency Services
OR Fraine Barracks Lane, Bldg 35
Bismarck, ND 58504

Notice provided under this provision does not meet the notice requirements for monetary claims against State found at North Dakota Century Code § 32-12.2-04.

14. INTEGRATION, MODIFICATION, AND CONFLICT IN DOCUMENTS

This Agreement constitutes the entire Agreement between Vendor and State. There are no understandings, agreements, or representations, oral or written, not specified within this Agreement. No alteration, amendment, or modification of this Agreement is effective unless it is reduced to writing, signed by the parties, and attached to the Agreement.

All terms and conditions contained in any end user agreements (e.g., automated click-throughs, shrink wrap, or browse wrap) are specifically excluded and null and void, and shall not alter the terms of this Agreement.

If any inconsistency exists between this Agreement and other provisions of collateral contractual agreements, which are made a part of this Agreement by reference or otherwise, the provisions of this Agreement control.

15. SEVERABILITY

If any term of this Agreement is declared by a court having jurisdiction to be illegal or unenforceable, the validity of the remaining terms will not be affected and, if possible, the rights and obligations of the parties are to be construed and enforced as if the Agreement does not contain the illegal or unenforceable term.

16. APPLICABLE LAW AND VENUE

This Agreement is governed by and construed according to the laws of the state of North Dakota. Any action to enforce this Agreement must be adjudicated exclusively in the state District Court of Burleigh County, North Dakota. Each party consents to the exclusive jurisdiction of such court and waives any claim of lack of jurisdiction or *forum non conveniens*.

17. ASSIGNMENT

Neither party may assign this Agreement or the party's rights under this Agreement without the written approval of the other party. Approval to assign may not be unreasonably withheld. This Agreement is equally binding on the respective parties and their successors and assigns.

18. <u>SPOLIATION - PRESERVATION OF EVIDENCE</u>

Vendor shall promptly notify State of all potential claims that arise or result from this Agreement. Vendor shall also take all reasonable steps to preserve all physical evidence and information that may be relevant to the circumstances surrounding a potential claim, while maintaining public safety, and grants to State the opportunity to review and inspect the evidence, including the scene of an accident.

19. WORK PRODUCT, EQUIPMENT, AND MATERIALS

All work product, equipment, and materials created for State or purchased by State under this Agreement belong to State and must be delivered to State at State's request upon expiration or termination of this Agreement.

20. CONFIDENTIAL INFORMATION

Vendor shall not use or disclose any information it receives from State under this Agreement that State has previously identified as confidential or exempt from mandatory public disclosure except as necessary to carry out the purposes of this Agreement or as authorized in advance by State. State shall not disclose any information it receives from Vendor that Vendor has previously identified as confidential and that State determines, in its sole discretion, is protected from mandatory public disclosure under a specific exception to the North Dakota open records law found in North Dakota Century Code chapter 44-04. The duty of State and Vendor to maintain confidentiality of information under this section continues beyond the term of this Agreement, including any extensions or renewals.

21. COMPLIANCE WITH PUBLIC RECORDS LAWS

Vendor understands that, except for disclosures prohibited in this Agreement, State must disclose to the public upon request any records it receives from Vendor. Vendor further understands that any records obtained or generated by Vendor under this Agreement, except for records that are confidential under this Agreement, may be open to the public upon request under certain circumstances under the North Dakota open records law. Vendor agrees to contact State immediately upon receiving a request for information under the open records law and to comply with State's instructions on how to respond to the request.

22. ATTORNEY FEES

If a lawsuit is filed by State to obtain performance due under this Agreement, and State is the prevailing party, Vendor shall pay State's reasonable attorney fees and costs in connection with the lawsuit, except when prohibited by North Dakota Century Code § 28-26-04.

23. ALTERNATIVE DISPUTE RESOLUTION – JURY TRIAL

State does not agree to any form of binding arbitration, mediation, or other forms of mandatory alternative dispute resolution. The parties may enforce their rights and remedies in judicial proceedings. State does not waive any right to a jury trial.

24. NONDISCRIMINATION AND COMPLIANCE WITH LAWS

Vendor shall comply with all laws, rules, and policies, including those relating to nondiscrimination, accessibility, and civil rights. Vendor shall timely file all required reports, make required payroll deductions, and timely pay all taxes and premiums owed, including sales and use taxes, unemployment compensation, and workers' compensation premiums. Vendor also shall have and keep current at all times during the term of this Agreement all licenses and permits required by law.

25. ACCESS TO BOOKS AND RECORDS

Vendor shall provide State, the federal government, and their duly authorized representatives access to the books, documents, papers, and records of Vendor, which are pertinent to the services provided under this Agreement, for the purpose of making an audit or examination, or for making excerpts and transcripts. All records, regardless of physical form, and the accounting practices and procedures of Vendor relevant to this Agreement are subject to examination by the North Dakota State Auditor, the Auditor's designee, or federal auditors. Vendor shall maintain all of these records for at least three years following completion of this Agreement and be able to provide them at any reasonable time. State, State Auditor, or Auditor's designee shall provide reasonable notice.

26. EXTENSION

State reserves the right to extend this Agreement for an additional period of time, not to exceed 90 days beyond the current termination date of this Agreement.

27. TIME IS OF THE ESSENCE

OWNER hereby acknowledges that time is of the essence for performance under this Agreement unless otherwise agreed to in writing by the parties.

FARGO CASS PUBLIC HEALTH

Signature DOS Somey	Signature
By Desi Fleming 05/13/2020	By Timothy J. Mahoney
DATE	DATE
Its Public Health Director	ItsCity of Fargo, Mayor
	45-6002069 Vendor's Federal Taxpayer Identification Number
STATE	OF NORTH DAKOTA
NORTH SERVI	H DAKOTA DEPARTMENT OF EMERGENCY CES
Ву	CODY SCHULZ DATE DEPUTY DIRECTOR
	OF NORTH DAKOTA H DAKOTA DEPARTMENT OF HUMAN SERVICES
By CHRIS DIREC	JONES DATE



Fargo Cass Public Health

1240 25th Street South
Fargo, ND 58103-2367
Phone: 701.241.1360 | Fax: 701.241.1366
www.FargoCassPublicHealth.com





MEMORANDUM

TO:

BOARD OF CITY COMMISSIONERS

FROM:

DESI FLEMING

DIRECTOR OF PÜBLIC HEALTH

DATE:

MAY 13, 2020

RE:

AGREEMENT FOR EMERGENCY GRANT WITH

DMF/IMPACT/ALEX STERN FOUNDATIONS FOR \$10,000

The attached emergency grant agreement is from DMF/Impact/Alex Stern Foundations for \$10,000. These funds are for COVID-19 related needs.

If you have any questions, please contact me at 241-1380.

Suggested Motion: Move to approve the Agreement for Emergency Grant funds.

DF/IIs Enclosure

DMF/Impact/Alex Stern Foundations Emergency Grant Agreement

As a condition of an emergency grant of \$10,000 to Gladys Ray Shelter from the DMF/Impact/Alex Stern COVID-19 Critical Services Fund ("The Foundations") for **general operating expenses**, the grantee agrees:

- 1. To use the emergency grant funds only for charitable purposes supporting operations related to the COVID-19 pandemic and in accordance with state and federal rules and regulations.
- 2. That no part of the grant shall be used to:
 - a. Carry on propaganda or otherwise attempt to influence legislation;
 - b. Influence the outcome of any public election;
 - c. Undertake any activity for any purpose other than a charitable purpose as defined by the Internal Revenue Service; and
 - d. Provide material support or resources to any individual or entity that it knows, or has reason to know, is an individual or entity that advocates, plans, sponsors, engages in, or has engaged in terrorist activity.
- 3. That the total amount of this grant may be recouped, when, in the sole judgment of The Foundations, such action is necessary to comply with requirements of the law or if the original conditions of the grant are not being fulfilled by the recipient.
- 4. To comply with information requirements of The Foundations by responding to requests for reports made by The Foundations.
- 5. That it is a 501(c)(3) tax-exempt organization in good standing with the Internal Revenue Service or it is a governmental entity within the state of ND or MN.
- 6. To permit The Foundations, at their request, to have complete access to the grantee's files and records for the purpose of making such financial audits, verifications, and investigations as it deems necessary concerning the grant.
- 7. To notify The Foundations, in writing, of any potential conflicts of interest with The Foundations. Potential conflicts of interest noted should be submitted to J. Patrick Traynor at ptraynor@dakmed.org.

The signatures below indicate acceptance of the conditions stipulated above.

Gladys Ray Shelter

(Name of Organization)	
Print Name:Desi Fleming	Title: Public Health Director
Signature: Destleming	Date: May 13, 2020



Fargo Cass Public Health

1240 25th Street South Fargo, ND 58103-2367 Phone: 701.241.1360 | Fax: 701.241.1366 www.FargoCassPublicHealth.com







MEMORANDUM

TO:

BOARD OF CITY COMMISSIONERS

FROM:

DESI FLEMING W

DIRECTOR OF PUBLIC HEALTH

DATE:

MAY 11, 2020

RE:

NOTICE OF GRANT AWARD FUNDING WITH THE NORTH DAKOTA DEPARTMENT OF HEALTH FOR \$60,000 FOR THE RYAN WHITE PART B PROGRAM NO.G19.650 CFDA NO.

93.917

This is a request to approve the attached notice of grant award with the North Dakota Department of Health for Ryan White Part B Program, HIV Care Formula Grants. The total funds awarded is \$60000.

No budget adjustments are needed.

If you have questions please contact Desi Fleming at 241.1380.

Suggested Motion: Move to approve the Agreement amendment with North Dakota Department of Health for Ryan White Case Management.

DF/IIs **Enclosure**



NOTICE OF GRANT AWARD

NORTH DAKOTA DEPARTMENT OF HEALTH

SFI	N 53771 (01-20	020)							
Grant Number G19.650		CFDA Name HIV Care Formula Gran	nts			CFDA Number 93.917			
FAIN Number X07HA00043-30		Grant Type (Check One ⊠ Program □ R&D		Grant Start Date 4/10/2020		Grant End Date 3/31/2021			
Federal Award Da 03/11/2020	ite	Federal Awarding Agend Health Resources Servi	Cy			GIO II ZOZI			
	effective and				rred until all i	parties have signed this document.			
Title of Project/Pro	ogram								
Ryan White Part B	3 Program			2201 HLH3431-0		(NEBSTI) Troject odde			
Grantee Name				Project Director					
Fargo Cass Public Address	Health			Lindsey VanderB Address	usch				
401 Third Ave N				2635 E Main Ave					
City/State/ZIP Cod				City/State/ZIP Co	de				
Fargo, ND 58102				Bismarck, ND 58	501				
Contact Name Larry Anenson				Contact Name	uaah				
Telephone Numbe	<u></u>			Lindsey VanderB Telephone Numb					
701-241-1360				701.328.4555	01				
Email Address	ND			Email Address		Total Costs \$60,000 \$0 \$60,000 \$60,000 \$60,000 \$10 \$60,000 \$10 \$10 \$10 \$10 \$10 \$10 \$10 \$10 \$10			
LAnenson@Fargo	ND.gov	NDD H.G. (S)		Ivanderbusch@no					
Amount Awarded		NDDoH Cost Shar \$60,000	re	Grantee Cos	t Share				
Previous Funds Av	warded	\$00,000		\$0 \$0					
Total Funds Award		\$60,000		\$0					
Indirect Rate		☐ Subrecipient waived i	indirect	☐ De minimus ra	te of 10%				
(Check One) Scope of Service		costs				10%			
health care safety special needs populated and supportive ser and expectations a agreeable to perfor Health Care, Vision Reporting Requirer Expenditures for refollowing month superiod ending June March 31, 2021 mg. Special Conditions Financial obligations scope of services of Requirements Adiabate provides and services of Requirements Adiabate provides and services of Services of Requirements Adiabate provides and services of Services of Services of Requirements Adiabate provides and services of Services	net for people ulations; and ers. To assis vices to meet the found in "Grming/reimbu Assistance, I ments eimbursemen bmitted via the 30, 2020 must be received of the Depa of this agreem rant Award is dendum and	e living with HIV; (2) expar (3) increase the appropria t HRSA and the RW progria t the needs of eligible clier Special Conditions" which resing for the services as list Medical Nutrution Therapy t will be submitted using the ne North Dakota Program of ust be received by July 15, ed by May 15, 2021. The timent is contingent upon nent will be covered as ear subject to the terms and of Grantee Assurances for North	nd available ate provising to ments living with its attaches sted for a winder and the "2020 The "2020 The funds being rily as 04/4 conditions Notice of Ces Use Or	pility of health care it ion of effective and et all these goals, the with HIV in North Died to this document ill enrolled clients: Case Management RW Request for Reg System (PRS). The final expenditure in made available 01/2020. It incorporated eithe Grant Awards issue	resources to culturally cor he Grantee a akota. Details. By signing Dutpatient/Ar, Medical Traimbursement e expenditue reimbursemby HRSA. Extra directly or lid by the NDI is Received;	underserved, vulnerable, and mpetent health care services by agrees to provide essential core s about the reimbursable services this award, your agency is mbulatory Health Services Oral			
Evic	dence of Gran	ntee's Acceptance		100		DDoH Acceptance			
Date	Signature	۸/ ،		Date	Signature				
05/11/2020	A X	Demine							
Desi Fleming	of Authorized Public H	Representative ealth Director		Typed Name/Title of Authorized Representative Kirby Kruger, Section Chief					
Date	Signature			Date	Signature				
Typed Name/Title of Timothy J. Ma	f Authorized honey, Ma	Representative ayor, City of Fargo		Typed Name/Title Brenda M. Weisz.	I of Authorized Chief Finance	d Representative			
	If at	tachments are referenced	I, they mu ndicated	st be returned with	the signed a	ward.			
If you did not receive attachments as indicated, contact the Program Director identified above.									







City of Fargo 225 Fourth Street North 701-241-1561 fax 701-241-1526

Memorandum

DATE:

5/14/2020

TO:

Mayor Mahoney and Board of City Commissioners

FROM:

Bruce Taralson, Inspections Administrator

SUBJECT:

Dangerous Building Notice and Order at 114 15 Street S., Fargo, ND 58103

This is to notify you that the property owner of 114 15 Street S., Fargo, ND 58103 the property that is subject of the attached Notice, has failed to comply with my order to either obtain a permit to repair or remove the heavily damaged structure at that location within the time allowed for that removal. In accordance with Fargo Municipal Code Article 21-0405, it will now be necessary for you to set a date for a hearing of this order at which time the property owner will be able to appear and show cause why the building should not be removed and the costs of that removal assessed against this property.

The recommendation is to make a motion, in accordance with FMC Article 21-0405, to set Monday, June 1, 2020 as the time and date for the hearing regarding the dangerous building order for the structure at 114 15 Street S., Fargo, ND 58103.

Fargo Inspections

City of Fargo 225 4th Street North 701-241-1561 701-476-6779 fax



NOTICE OF DANGEROUS BUILDING

TO:

Richard K Nelson 1449 2 Avenue S. Fargo, ND 58103

YOU ARE HEREBY Given Notice of the following:

- 1. That this Notice is being given to you pursuant to Fargo Municipal Code, Article 21-04 concerning Dangerous Buildings.
- 2. That the building with which this Notice is concerned is commonly known as 114 15 St S, and is located on that tract of land in the city of Fargo, more particularly described as follows:

Fullers Addition, Block 6

(hereinafter referred to as "the building")

- 3. That an inspection was made of the building on February 20, 2020 by Bill Thompson, Building Inspector, and on February 20, 2020 by James Haley, Deputy Assessor, of the City of Fargo.
- 4. That the building inspector for the City of Fargo has found the building, consisting of a single-story, wood-framed structure to be a Dangerous Building within the standards set forth in the Fargo Municipal Code, Article 21-04, Dangerous Buildings and IPMC Code 108.1.5 concerning Dangerous Structures.
- 5. This building has been found to be a dangerous building by the building inspector. This notice is to remain on this building until it is repaired, vacated, or demolished in accordance with the notice which has been given the owner, occupant, lessee, or mortgagee of this building and all other persons having an interest in said building as shown by the records of the register of deeds of the county of Cass. It is unlawful to remove this notice until such notice is complied with. Source: 1952 Rev. Ord. 21-0404.

- 6. That the owner of the building must demolish the building within 30 (thirty) days from the date of this notice or obtain a permit to repair. To obtain a permit, see 'Conditions Found Statement' below.
- 7. That the building is unsafe and is a dangerous building in the following respects: See 'Conditions Found Statement' below.
 - A. James Haley, of the City of Fargo has deemed that the building has been damaged or deteriorated to the extent of more than fifty (50) percent of its original value prior to the damage or deterioration. Source: Fargo Municipal Code, Article 21-0402 concerning Dangerous Buildings.
- 8. The building is unsafe and constitutes a public nuisance pursuant to Fargo Municipal Code, Article 21-04 concerning Dangerous Buildings and Section 116 of the International Building Code as adopted by Article 21-0101 of the Fargo Municipal Code.
- 9. You are further given Notice that unless the building is demolished within the time period set forth herein, the City of Fargo will take such steps as are necessary to cause said building to be demolished pursuant to Fargo Municipal Code, Article 21-04 concerning Dangerous Buildings and the International Building Code and the owner will be assessed such costs as are provided for therein.
- 10. Order for vacation of building. The undersigned building official has determined that the building or structure must be vacated as required by Section 108.2 of the International Property Maintenance Code, 2018 edition. Therefore, it is hereby ordered that the building or structure shall be vacated immediately, and remain vacated, on this 5th day of March, 2020.
- 11. Order to secure building. The undersigned building official has determined that the building must remain secured. Therefore, it is hereby ordered that all means of entering the building remain secured to prevent unauthorized entrance. **An inspector will continue to verify compliance.** Failure to keep the building secured will result in the City of Fargo hiring an independent contractor to secure the building. All expenses for securing the building will be assessed against the property.

Dated this 5th day of March, 2020.

Bill Thompson
Building Inspector

City of Fargo, ND

Conditions Found Statement

On , Building Inspector Bill Thompson, was present at 114 15 St S, Fargo, ND to address a complaint inspection. The following violations were found:

- Fascia is rotten/missing with signs of infestation.
- Foundation is showing signs of buckling.
- Roof is not water-tight with extensive water damage to interior.
- Property is being used for storage.
- There is no current water supply to the structure.
- Exterior is dilapidated.
- Volunteer growth around exterior or structure.

Bill Thompson Building Inspector City of Fargo, ND

Date Signed

Bruce Taralson Inspections Director

Date Signed



PUBLIC WORKS OPERATIONS



Fleet Management, Forestry, Streets & Sewers, Watermains & Hydrants 402 23rd STREET NORTH FARGO, NORTH DAKOTA 58102 PHONE: (701) 241-1453

FAX: (701) 241-8100

May 18, 2020

The Honorable Board of City Commissioners City of Fargo 225 4th Street North Fargo, ND 58102

Authorization to award the 2020/2021 Highway Deicing Salt contract to Compass Minerals America, Inc.

Commissioners:

Proposals were received and opened on Thursday, April 30, 2020, in response to a Request for Proposal (RFP) issued by Public Works for "Furnishing and Delivering Bulk Highway Deicing Salt". One (1) sealed response was received. The contract for the 2019/2020 season had an extension option available for 2020/2021. Consideration was given to this option as well as the new proposal; both were reviewed and fully analyzed by a selection committee made up of three (3) members of the Public Works Department staff.

The proposals were evaluated on:

- Experience
- **Product Costs**
- **Product Specifications**

Through the evaluation process, it was identified that the proposals met both the "Experience" and "Product Specifications" requirements of the RFP. Based on the attached RFP price tabulation the selection committee is making a recommendation to award the 2020/2021 Highway Deicing Salt contract to Compass Minerals America, Inc. at a price of \$101.69 per ton.

RECOMMENDED MOTION: I/we hereby move based on the request for proposal (RFP20080) to award the 2020/2021 Highway Deicing Salt contract to Compass Minerals America, Inc. at a price of \$101.69 per ton.

Respectfully submitted, July -

Paul Fiechtner

Public Works Services Manager

Bulk Highway Deicing Salt RFP BID Tab Fargo Public Works - 2020/2021

Company	Option 1 Price (3000 ton)	Option 1 Price Option 2 Price Total Option Total Option Total Cost (3000 ton) (2000 ton) 1 2 (Op. 1&2)	Total Option 1	Total Option 2	Total Cost (Op. 1&2)
Northern Salt Inc. (Contract Extension)	\$102.00	\$102.00	\$306,000.00	\$306,000.00 \$102,000.00 \$408,000.00	\$408,000.00
Compass Minerals America Inc.	\$101.69	\$101.69	\$305.070.00	\$305,070.00 \$101,690.00 \$406,760.00	\$406,760.00



Fleet Management, Forestry, Streets & Sewers, Watermeters, Watermains & Hydrants 402 23rd STREET NORTH FARGO, NORTH DAKOTA 58102 PHONE: (701) 241-1453 FAX: (701) 241-8100

May 13, 2020

The Honorable Board of City Commissioners City of Fargo 225 North Fourth Street Fargo, ND 58102

RE: RFP for Log Loader (RFP20052)

Commissioners:

On February 28th, 2020, proposals were received for one (1) Log Loader. Four proposals were submitted by four separate vendors.

The results were as follows:

<u>Firm</u>	Price
Northern Truck HIAB USA Truck Utilities	\$61,850.00 \$79,934.00 \$81,019.00
Bert's Truck State Bid Chassis	\$81,395.00 \$90,059.00

The review committee, consisting of Scott Liudahl, Tracy Zablotney, Ben Dow and Tanner Smedshammer, determined that all vendors met required specifications. Our recommendation is to purchase, based on lowest cost and meeting all specifications from Northern Truck of Fargo. Funding for this project is included in the 2020 Forestry Budget.

SUGGESTED MOTION:

Approve the recommendation to purchase one (1) Log Loader from Northern Truck of Fargo for the amount of \$151,909.00.

Respectfully Submitted,

Tanner Smedshammer Fleet Management Specialist



Request for Proposals (RFP20052) Log Loader 2/28/2020

Proposal Evaluation Summary

	Berts Truck	Northern Truck	Truck Utilities	HIAB USA
Manufacture Model	Lemco 8000	Hood 7000	Barko 80XLS	HIAB J14S 79i
Purchase Price	\$93,395.00	\$81,850.00	\$89,519.00	\$104,934.00
Trade In	\$12,000.00	\$20,000.00	\$8,500.00	\$25,000.00
Total	\$81,395.00	\$61,850.00	\$81,019.00	\$79,934.00
Chassis/Log Loader Total	\$171,454.00	\$151,909.00	\$171,078.00	\$169,993.00
Est. Delivery	70-84	45-90	150	200
OPTIONS				F .
ICC Bumper Extended Warranty	\$475.00 N/A	\$1,500.00	N/A	\$2,050.00
Chassis	\$90,059.00	\$90,059.00	\$90,059.00	\$90,059.00



PUBLIC WORKS OPERATIONS

Fleet Management, Forestry, Streets & Sewers, Watermains & Hydrants 402 23rd STREET NORTH FARGO, NORTH DAKOTA 58102

PHONE: (701) 241-1453 FAX: (701) 241-8100

May 18, 2020



The Honorable Board of City Commissioners City of Fargo 225 4th Street North Fargo, ND 58102

RE: Authorization to extend the 2017 Lawn Maintenance Services contracts with

Valley Green & Associates and Glacier Snow Management Company for the

2020 mowing season.

Commissioners:

In March of 2017, Public Works issued a Request for Proposal (RFP) for lawn maintenance services for the 2017 mowing season at various locations throughout the city. Upon the closing of the RFP a committee made up of the Public Works Services Manager, Public Works Streets Supervisor, and Public Works Director reviewed the proposals received on the following criteria:

Work Performance "references" (15%), Previous Work Experience (50%) Price (35%) "Attached Bid Tab"

Based on the established evaluation criteria, contracts were extended to Valley Green & Associates and Glacier Snow Management Company. As part of the 2017 RFP, language was included that allows for four (4) one (1) year extensions under the original terms of the RFP. Public Works staff has visited with both 2017 contract holders and at this time we are requesting authorization to extend their contracts for the 2020 mowing season under the same terms and pricing of the initial 2017 RFP (RFP17063 and RFP17155).

RECOMMENDED MOTION: I/we hereby move, based on the request for proposal (RFP17063 and RFP17155), to extend the initial 2017 lawn maintenance services contacts with Valley Green & Associates and Glacier Snow Management Company for the 2020 mowing season.

Respectfully submitted,

Paul Fiechtner

Public Works Services Manager

SERVICES AGREEMENT

LAWN MAINTENANCE SERVICES

I. Agreement

This agreement is between the City of Fargo (City) and Valley Green & Associates (Contractor) to provide lawn maintenance services for the City. This agreement shall commence upon signing by both parties and expire on October 31, 2020. The term of this agreement may be extended, if accepted and signed by the Contractor and City, for one (1) additional one (1) year extension.

II. Scope of Services

The contractor will perform the lawn maintenance services as set forth within this agreement. It will be up to the individual contractor's discretion to perform the services as weather conditions permit.

Lawn Maintenance Services: All grass shall be mowed on a weekly basis, or as directed. Grass will be maintained at a height of approximately three and one-half (3 ½) inches. Upon completion a mowed area shall be free of clumped grass, tire tracks or ruts from contractor's mowing equipment. Turf shall be cut in a professional manner as not to scalp turf or leave any areas of uncut grass. Care shall be taken to prevent discharge of grass clippings onto any adjacent private properties or onto any paved surface such as streets, jogging trails, sidewalks or storm drain system. These surfaces should be swept/blown clean by the Contractor immediately after each mowing. Contractor shall pick up all litter before each mowing, which is subsidiary to the mowing bid, and remove same from site. If in the course of mowing, trash is overlooked and shredded by mowers, it should immediately be collected and disposed of properly by the contractor. If mowing is interrupted by inclement weather, the Contractor shall continue mowing at the same location on the next available mowing day. The Director of Operations has the authority to cancel or schedule mowing cycles on a week-to-week basis. Any cancellations will be based upon need, prevailing weather conditions and available funding.

Trimming: Contractor will trim all turf areas on a weekly basis or as directed in association with mowing cycle. All trimming shall be accomplished maintaining the three and one-half inches (3 ½") cutting height. All trimming must be performed concurrently with mowing operations. Turf shall be trimmed in a professional manner as not to scalp the grass or leave areas of uncut grass. All amenities (trees, poles, signs, etc.) shall be trimmed around. Special care shall be given in trimming around small trees. Care should be taken to prevent discharge of grass clippings onto any paved surface such as streets, parking lots, sidewalks, driveways or adjacent properties. Any material so discharged shall be removed immediately after trimming.

Weed Control: Contractor will perform two weed control applications of all properties during each season's term. The Contractor shall perform weed control spraying on City properties as designated (Spring, Pre-emergent Herbicide & Midsummer, Post-emergent Herbicide) Soil Sterilant may not be used unless directed by the City. It shall be the Contractor's responsibility to determine the most appropriate times of year to apply treatment within the confines of the general guidance provided above. The Contractor shall use the necessary equipment in order to accomplish the work in a satisfactory manner. The Contractor shall arrange operations so that the herbicides will not be distributed beyond the limit of property sprayed. The Contractor shall apply the herbicides using nozzles and pressure necessary for a proper application. The Contractor shall supply water for any chemical mixes developed for the purpose of spraying weed treatment. The materials used by the Contractor must be of such composition and of sufficient strength to kill weeds, but may not sterilize the soil. The chemicals used shall not be toxic or harmful in any manner to animals or human beings when used in prescribed manner. The materials used shall not harm desirable vegetation such as trees or turf. The materials used shall not be flammable or leave an oily residue that will discolor or leave a slippery film on sidewalks and curbs. The City may at any time during the spraying operation take samples to check materials being used. Upon request, the Contractor shall provide the City with information regarding chemicals applied to specified locations. In addition, the Contractor shall upon request provide the City with specimen labels of chemicals applied. Contractor shall furnish all labor, materials, equipment, permits, fees and insurance coverage for weed control applications.

<u>Property Damage:</u> Contractors will be notified by the Director of Operations of any property damage that occurs as a result of lawn maintenance services. Notification will be within 48 hours of Director of Operations becoming aware of such property damage. The contractor will be solely and wholly financially liable for any damaged property, as a result of negligence on the part of the Contractor.

III. Responsibility of the City

City shall oversee the execution of this agreement and disbursing of funds.

IV. Contractor's Compensation and Method of Payment

City will reimburse Contractor for services render per mowing event as shown in the attached Exhibit A. All final invoices shall be submitted no later than December 1 of the contract year.

V. Termination of the Agreement

This contract may be terminable at will by either party after giving ten (10) days written notice to the other party.

VI. Assignability

This agreement will not be assigned or transferred by Contractor to another party without the prior written consent of the City.

VII. Hold Harmless and Insurance

Contractor agrees to indemnify and hold City harmless from any and all claims, demands or causes of action resulting from the provision of services as described in this contract. All insurance (Worker's Compensation, Comprehensive General Liability, and/or Automobile) shall be maintained at the expense of the contractor during the term of this contract.

VIII. Contractor Records

Contractor shall maintain accurate and updated records of all reimbursable services provided to City under the terms of this agreement, and shall record the date such services are provided. Such records shall conform to generally recognized accounting principles. The City, or their authorized representatives, shall have access to any records of Contractor pertinent to the agreement.

IX. Monitoring and Evaluation

City may monitor and evaluate Contractor progress and performance to assure that the terms of this agreement are being satisfactorily met. Contractor shall cooperate with City relating to such monitoring and evaluation.

X. Independence of Recipient

Contractor is not the agent or employee of City. Contractor is solely responsible for its acts and the acts of its agents, employees and subcontractors.

XI. Conflict of Interest

Contractor agrees that it does not have any undisclosed influence or relationship with City staff regarding the award or performance of this contract.

XII. Entire Agreement

The provisions as set forth in Items I, and all attachments of this agreement constitute the entire agreement between the parties.

IN WITNESS WHEREOF, the undersigned enter into this agreement.

Date: 5/12/20

Valley Green & Associates

By:

Its: Vice Procider

Date:	
	CITY OF FARGO, North Dakota, a North Dakota Municipal Corporation
	Dr. Timothy J. Mahoney, Mayor
ATTEST:	
Steve Sprague, City Auditor	 :

Valley Green Mowing		
Ta)	Valley G	reen
Location	Lawn Maintenance Unit Price \$	Weed Control Unit Price
Harwood Groves		
801 Harwood Drive South	\$11.33	\$55.62
707 Harwood Drive South	\$11.33	\$55,62
701 Harwood Drive South	\$11.33	\$55,62
619 Harwood Drive South	\$11,33	\$55,62 \$55,62
601 Harwood Drive South 517 Harwood Drive South	\$11,33 \$11,33	\$55.62
509 Harwood Drive South	\$11.33	\$55,62
502 Harwood Drive South	\$11.33	\$55.62
501 Harwood Drive South	\$11,33	\$55.62
437 Harwood Drive South	\$11,33	\$55.62
520 Hackberry Drive South	\$11,33	\$55,62
602 Hackberry Drive South	\$11.33	\$55.62
610 Hackberry Drive South	\$11,33	\$55,62
618 Hackberry Drive South	\$11.33	\$55.62 \$55.62
626 Hackberry Drive South 702 Hackberry Drive South	\$11,33 \$11.33	\$55,62
720 Hackberry Drive South	\$11.33	\$55,62
726 Hackberry Drive South	\$11.33	\$55.62
802 Hackberry Drive South	\$11.33	\$55.62
1100/1200 Block Harwood Drive (Islands/3 Total)	\$11,33	\$55,62
and the second s	\$226.60	\$1,112.40
Burrit-Kennedy Addition	T (0.24	\$50.47
3506 River Drive South 3512 River Drive South	\$8.24 \$8.24	\$50.47
3512 River Drive South	\$8.24	\$50.47
3524 River Drive South	\$8.24	\$50.47
3532 River Drive South	\$8.24	\$50,47
3538 River Drive South	\$8.24	\$50,47
3602 River Drive South	\$8.24	\$50.47
3610 River Drive South	\$8,24	\$50.47
3618 River Drive South	\$8.24	\$50.47 \$50.47
3626 River Drive South 3632 River Drive South	\$8.24 \$8.24	\$50.47
3638 River Drive South	\$8.24	\$50.47
3644 River Drive South	\$8.24	\$50,47
3650 River Drive South	\$8.24	\$50.47
3656 River Drive South	\$8.24	\$50.47
3662 River Drive South	\$8,24	\$50.47
3668 River Drive South	\$8,24	\$50,47
3674 River Drive South	\$8.24	\$50.47
3676 River Drive South	\$8.24	\$50.47 \$50.47
3702 River Drive South 3714 River Drive South	\$8.24 \$8.24	\$50.47
3720 River Drive South	\$8.24	\$50.47
3726 River Drive South	\$8.24	\$50.47
3732 River Drive South	\$8,24	\$50.47
3738 River Drive South	\$8.24	\$50.47
3802 River Drive South	\$8,24	\$50,47
3808 River Drive South	\$8.24	\$50.47
3820 River Drive South	\$8.24	\$50,47
3830 River Drive South	\$8.24	\$50.47 \$50.47
3832 River Drive South 3838 River Drive South	\$8.24	\$50.47
3842 River Drive South	\$8.24	\$50.47
3902 River Drive South	\$8.24	\$50,47
3908 River Drive South	\$8.24	\$50.47
3914 River Drive South	\$8.24	\$50.47
3920 River Drive South	\$8.24	\$50.47
3926 River Drive South	\$8.24	\$50.47
1213 El Cano Drive South	\$40.00 \$344.88	\$65.00 \$1,932.39
University Drive, 32nd Ave - Rose Coulee	, , , , , , , , , , , , , , , , , , ,	9±,332.33
University Drive, 32110 Ave - Rose Coulee University Drive S. Center Islands (7 islands)	\$100.00	\$205.00
University Drive West Frontage Road (3 islands)	\$55.00	\$115.00

University Drive East Boulevard from 3534 to 40th Avenue	\$40.00	\$85.00
	\$195.00	\$405.00
Rosewood Park Addition		
4117 15th Street South	\$10,30	\$40.17
4120 15th Street South	\$10.30	\$40.17
4123 15th Street South	\$10.30	\$40.17
4126 15th Street South	\$10.30	\$40_17
4122 17th Street South	\$10.30	\$40.17
4127 17th Street South	\$10.30	\$40.17
4128 17th Street South	\$10,30	\$40.17
	\$72.10	\$281.19
Rose Creek 2nd Addition		
2130 Sterling Rose Lane South	\$10.30	\$80.34
2130 Stelling Rose Lane South	\$10.30	\$80.34
Door Cural, Ash Ashlistan	\$10.50	380.34
Rose Creek 4th Addition		
4609 Rose Creek Parkway South	\$19,57	\$47.38
4603 Rose Creek Parkway South	\$19.57	\$47.38
4502 Rose Creek Parkway South	\$19.57	\$47,38
	\$58.71	\$142.14
Oak Creek		
4497 Oakcreek Drive South	\$9,27	\$45,32
4493 Oakcreek Drive South	\$9.27	\$45,32
4489 Oakcreek Drive South	\$9.27	\$45.32
4485 Oakcreek Drive South	\$9.27	\$45.32
4481 Oakcreek Drive South	\$9.27	\$45.32
4477 Oakcreek Drive South	\$9,27	\$45.32
4473 Oakcreek Drive South	\$9.27	\$45.32
4469 Oakcreek Drive South	\$9,27	\$45.32
4465 Oakcreek Drive South	\$9.27	\$45.32
4461 Oakcreek Drive South	\$9.27	\$45.32
4457 Oakcreek Drive South	\$9,27	\$45,32
4453 Oakcreek Drive South	\$9.27	\$45.32
4449 Oakcreek Drive South	\$9.27	\$45.32
Coulee's Crossing 4603 25th Street South	\$14.42	\$53,36
4733 Douglas Drive South	\$14,42	\$53,36
4741 Douglas Drive South	\$14.42	\$53.36
4749 Douglas Drive South	\$14.42	\$53.36
4769 Douglas Drive South	\$36,05	\$53.36
2593 Rose Creek Parkway South	\$14.42	\$53.36
2596 Rose Creek Parkway South	\$14.42	\$53,36
Copperfield Court	\$122.57	\$373.52
4003 Copperfield Court South	\$21.63	\$50.47
4009 Copperfield Court South	\$21.63	\$50,47
4015 Copperfield Court South	\$21.63	\$50,47
4021 Copperfield Court South	\$21.63	\$50,47
		\$50,47
4027 Copperfield Court South	521.63	
	\$21,63 \$21.63	\$50.47
4033 Copperfield Court South	\$21.63	\$50.47
4033 Copperfield Court South Prairie Rose Addition	\$21.63	\$50.47
4033 Copperfield Court South Prairie Rose Addition 3173 40th Avenue South	\$21.63 \$129.78	\$50.47 \$302.82
4033 Copperfield Court South Prairie Rose Addition 3173 40th Avenue South 3930 33rd Street South	\$21.63 \$129.78 \$12.36	\$50.47 \$302.82 \$21.63
4033 Copperfield Court South Prairie Rose Addition 3173 40th Avenue South 3930 33rd Street South 3932 33rd Street South	\$21.63 \$129.78 \$12.36 \$12.36	\$50.47 \$302.82 \$21.63 \$21.63
4033 Copperfield Court South Prairie Rose Addition 3173 40th Avenue South 3930 33rd Street South 3932 33rd Street South 3934 33rd Street South	\$21.63 \$129.78 \$12.36 \$12.36 \$12.36 \$12.36	\$50.47 \$302.82 \$21.63 \$21.63 \$21.63
4033 Copperfield Court South Prairie Rose Addition 3173 40th Avenue South 3930 33rd Street South 3932 33rd Street South 3934 33rd Street South 3936 33rd Street South	\$21.63 \$129.78 \$12.36 \$12.36 \$12.36 \$12.36 \$12.36	\$50.47 \$302.82 \$21.63 \$21.63 \$21.63 \$21.63
4033 Copperfield Court South Prairie Rose Addition 3173 40th Avenue South 3930 33rd Street South 3932 33rd Street South 3934 33rd Street South 3936 33rd Street South 3938 33rd Street South	\$21.63 \$129.78 \$12.36 \$12.36 \$12.36 \$12.36 \$12.36 \$12.36	\$50.47 \$302.82 \$21.63 \$21.63 \$21.63 \$21.63 \$21.63
4033 Copperfield Court South Prairie Rose Addition 3173 40th Avenue South 3930 33rd Street South 3934 33rd Street South 3934 33rd Street South 3938 33rd Street South 3938 33rd Street South 3938 33rd Street South	\$21.63 \$129.78 \$12.36 \$12.36 \$12.36 \$12.36 \$12.36 \$12.36 \$12.36 \$12.36	\$50.47 \$302.82 \$21.63 \$21.63 \$21.63 \$21.63 \$21.63 \$21.63
4033 Copperfield Court South Prairie Rose Addition 3173 40th Avenue South 3930 33rd Street South 3934 33rd Street South 3936 33rd Street South 3936 33rd Street South 3938 33rd Street South 3942 33rd Street South 3944 33rd Street South	\$21.63 \$129.78 \$12.36 \$12.36 \$12.36 \$12.36 \$12.36 \$12.36 \$12.36 \$12.36	\$50.47 \$302.82 \$21.63 \$21.63 \$21.63 \$21.63 \$21.63 \$21.63 \$21.63
4033 Copperfield Court South Prairie Rose Addition 3173 40th Avenue South 3930 33rd Street South 3932 33rd Street South 3934 33rd Street South 3936 33rd Street South 3938 33rd Street South 3942 33rd Street South 3944 33rd Street South 3940 33rd Street South 3941 33rd Street South	\$21.63 \$129.78 \$12.36 \$12.36 \$12.36 \$12.36 \$12.36 \$12.36 \$12.36 \$12.36 \$12.36	\$50.47 \$302.82 \$21.63 \$21.63 \$21.63 \$21.63 \$21.63 \$21.63 \$21.63 \$21.63 \$21.63
4033 Copperfield Court South Prairie Rose Addition 3173 40th Avenue South 3930 33rd Street South 3934 33rd Street South 3934 33rd Street South 3938 33rd Street South 3942 33rd Street South 3942 33rd Street South 3942 33rd Street South 3943 397d Street South 3944 33rd Street South 3044 33rd Street South 3044 33rd Street South	\$21.63 \$129.78 \$12.36 \$12.36 \$12.36 \$12.36 \$12.36 \$12.36 \$12.36 \$12.36 \$12.36 \$12.36	\$50.47 \$302.82 \$21.63 \$21.63 \$21.63 \$21.63 \$21.63 \$21.63 \$21.63 \$21.63 \$21.63 \$21.63 \$21.63
4033 Copperfield Court South Prairie Rose Addition 3173 40th Avenue South 3930 33rd Street South 3934 33rd Street South 3934 33rd Street South 3938 33rd Street South 3942 33rd Street South 3942 33rd Street South 3942 33rd Street South 3944 33rd Street South 3040 39th Avenue South 3204 39th Avenue South 3209 39th Avenue South	\$21.63 \$129.78 \$12.36 \$12.36 \$12.36 \$12.36 \$12.36 \$12.36 \$12.36 \$12.36 \$12.36 \$12.36 \$12.36	\$50.47 \$302.82 \$21.63 \$21.63 \$21.63 \$21.63 \$21.63 \$21.63 \$21.63 \$21.63 \$21.63 \$21.63 \$21.63 \$21.63
4033 Copperfield Court South Prairie Rose Addition 3173 40th Avenue South 3930 33rd Street South 3934 33rd Street South 3934 33rd Street South 3938 33rd Street South 3938 33rd Street South 3942 33rd Street South 3942 33rd Street South 3942 33rd Street South 3040 39th Avenue South 3204 39th Avenue South 3209 39th Avenue South 3210 39th Avenue South	\$21.63 \$129.78 \$129.78 \$12.36 \$12.36 \$12.36 \$12.36 \$12.36 \$12.36 \$12.36 \$12.36 \$12.36 \$12.36 \$12.36 \$12.36	\$50.47 \$302.82 \$21.63 \$21.63 \$21.63 \$21.63 \$21.63 \$21.63 \$21.63 \$21.63 \$21.63 \$21.63 \$21.63 \$21.63
4033 Copperfield Court South Prairie Rose Addition 3173 40th Avenue South 3930 33rd Street South 3932 33rd Street South 3934 33rd Street South 3938 33rd Street South 3938 33rd Street South 3943 33rd Street South 3942 33rd Street South 3944 33rd Street South 3201 39th Avenue South 3209 39th Avenue South 3210 39th Avenue South 3210 39th Avenue South 3215 39th Avenue South	\$21.63 \$129.78 \$129.78 \$12.36 \$12.36 \$12.36 \$12.36 \$12.36 \$12.36 \$12.36 \$12.36 \$12.36 \$12.36 \$12.36 \$12.36 \$12.36	\$50.47 \$302.82 \$21.63 \$21.63 \$21.63 \$21.63 \$21.63 \$21.63 \$21.63 \$21.63 \$21.63 \$21.63 \$21.63 \$21.63
4033 Copperfield Court South Prairie Rose Addition 3173 40th Avenue South 3930 33rd Street South 3934 33rd Street South 3934 33rd Street South 3936 33rd Street South 3938 33rd Street South 3942 33rd Street South 3942 33rd Street South 3942 33rd Street South 3944 33rd Street South 3201 39th Avenue South 3204 39th Avenue South 3210 39th Avenue South 3210 39th Avenue South 3215 39th Avenue South 3215 39th Avenue South 3215 39th Avenue South	\$21.63 \$129.78 \$12.36 \$12.36 \$12.36 \$12.36 \$12.36 \$12.36 \$12.36 \$12.36 \$12.36 \$12.36 \$12.36 \$12.36 \$12.36 \$12.36 \$12.36 \$12.36 \$12.36 \$12.36	\$50.47 \$302.82 \$21.63 \$21.63 \$21.63 \$21.63 \$21.63 \$21.63 \$21.63 \$21.63 \$21.63 \$21.63 \$21.63 \$21.63 \$21.63 \$21.63
4033 Copperfield Court South Prairie Rose Addition 3173 40th Avenue South 3930 33rd Street South 3932 33rd Street South 3934 33rd Street South 3936 33rd Street South 3938 33rd Street South 3943 33rd Street South 3942 33rd Street South 3942 33rd Street South 3942 33rd Street South 3943 33rd Street South 3944 33rd Street South 3201 39th Avenue South 3201 39th Avenue South 3210 39th Avenue South 3215 39th Avenue South 3215 39th Avenue South 3215 39th Avenue South 3221 39th Avenue South	\$21.63 \$129.78 \$12.36 \$12.36 \$12.36 \$12.36 \$12.36 \$12.36 \$12.36 \$12.36 \$12.36 \$12.36 \$12.36 \$12.36 \$12.36 \$12.36 \$12.36 \$12.36 \$12.36 \$12.36 \$12.36	\$50.47 \$302.82 \$21.63 \$21.63 \$21.63 \$21.63 \$21.63 \$21.63 \$21.63 \$21.63 \$21.63 \$21.63 \$21.63 \$21.63 \$21.63 \$21.63 \$21.63 \$21.63
4033 Copperfield Court South Prairie Rose Addition 3173 40th Avenue South 3930 33rd Street South 3932 33rd Street South 3934 33rd Street South 3938 33rd Street South 3938 33rd Street South 3942 33rd Street South 3942 33rd Street South 3944 33rd Street South 3043 39th Avenue South 3201 39th Avenue South 3201 39th Avenue South 3210 39th Avenue South 3211 39th Avenue South 3212 39th Avenue South 3227 39th Avenue South 3227 39th Avenue South	\$21.63 \$129.78 \$12.36	\$50.47 \$302.82 \$21.63 \$21.63 \$21.63 \$21.63 \$21.63 \$21.63 \$21.63 \$21.63 \$21.63 \$21.63 \$21.63 \$21.63 \$21.63 \$21.63 \$21.63 \$21.63 \$21.63
Prairie Rose Addition 3173 40th Avenue South 3930 33rd Street South 3932 33rd Street South 3934 33rd Street South 3936 33rd Street South	\$21.63 \$129.78 \$12.36	\$50.47 \$302.82 \$21.63 \$21.63 \$21.63 \$21.63 \$21.63 \$21.63 \$21.63 \$21.63 \$21.63 \$21.63 \$21.63 \$21.63 \$21.63 \$21.63 \$21.63 \$21.63 \$21.63

17		
3311 39th Avenue South	\$12,36	\$21,63
3315 39th Avenue South	\$12.36	\$21,63
3321 39th Avenue South	\$12.36	\$21.63
3333 39th Avenue South	\$12.36	\$21.63
3339 39th Avenue South	\$12.36	\$21,63
3347 39th Avenue South	\$12.36	\$21.63
3355 39th Avenue South	\$12.36	\$21,63
3361 39th Avenue South	\$12,36	\$21.63
3365 39th Avenue South	\$12.36	\$21.63
3369 39th Avenue South	\$12,36	\$21.63
3373 39th Avenue South	\$12.36	\$21,63
3401 39th Avenue South	\$12.36	\$21.63
3405 39th Avenue South	\$12,36	\$21.63
3409 39th Avenue South	\$12,36	\$21,63
3415 39th Avenue South	\$12.36	\$21.63
3419 39th Avenue South	\$12.36	\$21,63
3423 39th Avenue South	\$12.36	\$21.63
3427 39th Avenue South	\$12.36	\$21.63
	\$457.32	\$800.31
Heisersites Drive Dage Coules - F3nd Ave	¥137.32	¥000.51
University Drive Rose Coulee - 52nd Ave		
University Drive S. Center Islands (6 islands)	\$35.00	\$94.30
University Drive East Boulevard from 49th Ave - 52nd Ave	\$25.00	\$59.50
52nd Ave Center Islands from Red River - 25th Street (4 islands)	\$30,00	\$80.00
52nd Ave South Frontage Road/ South Boulevard from University Drive - 18th Street	\$45.00	\$178.50
52nd Ave South Boulevard/Area to Fence from 18th Street - 20th Street	\$25.00	\$61.25
25th Street Center Island between Rose Creek Blvd S - 52nd Avenue (1 island)	\$25.00	\$71.75
	\$185.00	\$545.30
River Vili		
1136 55th Avenue South	\$8.24	\$33.99
1130 55th Avenue South	\$8.24	\$33,99
1124 55th Avenue South	\$8.24	\$33.99
1118 55th Avenue South	\$8.24	\$33.99
1112 55th Avenue South	\$8,24	\$33,99
1106 55th Avenue South	\$8.24	\$33.99
1100 55th Avenue South	\$8.24	\$33,99
5442 11th Street South	\$8,24	\$33.99
5436 11th Street South	\$8.24	\$33,99
5430 11th Street South	\$8.24	\$33.99
5424 11th Street South	\$8.24	\$33,99
5418 11th Street South	\$8.24	\$33.99
5412 11th Street South	\$8.24	\$33.99
5406 11th Street South	\$8.24	\$33.99
5400 11th Street South	\$8.24	\$33.99
University Drive from 52nd Avenue - 58th Avenue, Island and 2 Boulevards	\$25.00	\$35,00
South State from Sand Avenue South Avenue, Island and 2 bodievalus	\$148.60	\$544.85
Chaire and	γ1 -1 0.00	y344.03
Chrisan 2nd		
1213 71st Avenue South	\$28.84	\$112.27
7005 South University Drive	\$28.84	\$112.27
7013 South University Drive	\$28.84	\$112.27
7305 University Drive S.	\$46.35	\$114.33
	\$132.87	\$451.14
	(<u>*</u>	3
7Eth Stroot C EOth Avenue CAth Avenue		
25th Street S., 58th Avenue - 64th Avenue		
25th Street S. West Frontage Road	\$40.00	\$157-85
i i	\$40.00	\$157.85
38th Street S., 52nd Avenue - 56th Avenue		
38th Street S., 52nd Avenue - 56th Avenue Center Islands (4 islands)	\$35.00	\$70.00
John Street 34, 32110 Avenue - John Avenue Center Islands 14 Islands		
m 1 - 11 - n 1 - 1 - 1 - 1 - 1 - 1 - 1 -	\$35.00	\$70.00
Dakota West 2nd Addition		
1703 52nd Street South	\$61.80	\$114.33
1705 52nd Street South	\$61.80	\$114.33
	\$123.60	\$228.66
10th August C	Accessed to	********
40th Avenue S.		
South Boulevard 42nd Street - 45th Street	\$90.00	\$326,38
43rd Street 2 Islands and West Boulevard	\$25,00	\$76.00
4010 43rd Street S.	\$35.00	\$115.00
3949 40th Avenue S. (Boulvard and 15' North of Sidewalk)	\$20.00	\$63.00
N N	\$170.00	\$580.38
Osgood		
Osgood		
6636 40th Avenue S.	\$36.05	\$141.11

	\$179.38	\$248.88
2401 3rd Ave N	\$72.50	95.13
105 25th ST N	\$106.88	\$153.75
Old BSE Buildings	\$85.00	\$149.75
36th Ave & Veterans	\$25.00	\$55.00
48th Avenue to 52nd Avenue	\$60,00	\$94,75
Veterans	\$300.00	\$0.00
Two Retention Ponds	\$300.00	
Rocking Horse/McMahon	\$441.55	\$1,604.21
40th Ave. S, Drain 27 - 45th St. (3 Islands) - We did this one last year	\$45.00	\$52.00
40th Ave. S, Drain 27 - 63rd St. (6 Islands)	\$36.05	\$141,11
Veterans Blvd, 40th - 48th Ave(3 Islands)	\$36.05	\$141.11
4104 55th Street S.	\$36.05	\$141,11
5697 44th Avenue S.	\$36.05	\$141.11
5650 44th Avenue S.	\$36,05	\$141.11
4475 Veterans Boulevard S.	\$36,05	\$141.11
4251 Veterans Boulevard S.	\$36.05	\$141.11
6000 40th Avenue S.	\$36.05	\$141.11
4002 66th Street S.	\$36.05	\$141.11

SERVICES AGREEMENT

LAWN MAINTENANCE SERVICES

I. Agreement

This agreement is between the City of Fargo (City) and Glacier Snow Management Company (Contractor) to provide lawn maintenance services for the City. This agreement shall commence upon signing by both parties and expire on October 31, 2020. The term of this agreement may be extended, if accepted and signed by the Contractor and City, for one (1) additional one (1) year extension.

II. Scope of Services

The contractor will perform the lawn maintenance services as set forth within this agreement. It will be up to the individual contractor's discretion to perform the services as weather conditions permit.

Lawn Maintenance Services: All grass shall be mowed on a weekly basis, or as directed. Grass will be maintained at a height of approximately three and one-half (3 ½) inches. Upon completion a mowed area shall be free of clumped grass, tire tracks or ruts from contractor's mowing equipment. Turf shall be cut in a professional manner as not to scalp turf or leave any areas of uncut grass. Care shall be taken to prevent discharge of grass clippings onto any adjacent private properties or onto any paved surface such as streets, jogging trails, sidewalks or storm drain system. These surfaces should be swept/blown clean by the Contractor immediately after each mowing. Contractor shall pick up all litter before each mowing, which is subsidiary to the mowing bid, and remove same from site. If in the course of mowing, trash is overlooked and shredded by mowers, it should immediately be collected and disposed of properly by the contractor. If mowing is interrupted by inclement weather, the Contractor shall continue mowing at the same location on the next available mowing day. The Director of Operations has the authority to cancel or schedule mowing cycles on a week-to-week basis. Any cancellations will be based upon need, prevailing weather conditions and available funding.

Trimming: Contractor will trim all turf areas on a weekly basis or as directed in association with mowing cycle. All trimming shall be accomplished maintaining the three and one-half inches (3 ½") cutting height. All trimming must be performed concurrently with mowing operations. Turf shall be trimmed in a professional manner as not to scalp the grass or leave areas of uncut grass. All amenities (trees, poles, signs, etc.) shall be trimmed around. Special care shall be given in trimming around small trees. Care should be taken to prevent discharge of grass clippings onto any paved surface such as streets, parking lots, sidewalks, driveways or adjacent properties. Any material so discharged shall be removed immediately after trimming.

Weed Control: Contractor will perform two weed control applications of all properties during each season's term. The Contractor shall perform weed control spraying on City properties as designated (Spring, Pre-emergent Herbicide & Midsummer, Post-emergent Herbicide) Soil Sterilant may not be used unless directed by the City. It shall be the Contractor's responsibility to determine the most appropriate times of year to apply treatment within the confines of the general guidance provided above. The Contractor shall use the necessary equipment in order to accomplish the work in a satisfactory manner. The Contractor shall arrange operations so that the herbicides will not be distributed beyond the limit of property sprayed. The Contractor shall apply the herbicides using nozzles and pressure necessary for a proper application. The Contractor shall supply water for any chemical mixes developed for the purpose of spraying weed treatment. The materials used by the Contractor must be of such composition and of sufficient strength to kill weeds, but may not sterilize the soil. The chemicals used shall not be toxic or harmful in any manner to animals or human beings when used in prescribed manner. The materials used shall not harm desirable vegetation such as trees or turf. The materials used shall not be flammable or leave an oily residue that will discolor or leave a slippery film on sidewalks and curbs. The City may at any time during the spraying operation take samples to check materials being used. Upon request, the Contractor shall provide the City with information regarding chemicals applied to specified locations. In addition, the Contractor shall upon request provide the City with specimen labels of chemicals applied. Contractor shall furnish all labor, materials, equipment, permits, fees and insurance coverage for weed control applications.

<u>Property Damage</u>: Contractors will be notified by the Director of Operations of any property damage that occurs as a result of lawn maintenance services. Notification will be within 48 hours of Director of Operations becoming aware of such property damage. The contractor will be solely and wholly financially liable for any damaged property, as a result of negligence on the part of the Contractor.

III. Responsibility of the City

City shall oversee the execution of this agreement and disbursing of funds.

IV. Contractor's Compensation and Method of Payment

City will reimburse Contractor for services render per mowing event as shown in the attached Exhibit A. All final invoices shall be submitted no later than December 1 of the contract year.

V. Termination of the Agreement

This contract may be terminable at will by either party after giving ten (10) days written notice to the other party.

VI. Assignability

This agreement will not be assigned or transferred by Contractor to another party without the prior written consent of the City.

VII. Hold Harmless and Insurance

Contractor agrees to indemnify and hold City harmless from any and all claims, demands or causes of action resulting from the provision of services as described in this contract. All insurance (Worker's Compensation, Comprehensive General Liability, and/or Automobile) shall be maintained at the expense of the contractor during the term of this contract.

VIII. Contractor Records

Contractor shall maintain accurate and updated records of all reimbursable services provided to City under the terms of this agreement, and shall record the date such services are provided. Such records shall conform to generally recognized accounting principles. The City, or their authorized representatives, shall have access to any records of Contractor pertinent to the agreement.

IX. Monitoring and Evaluation

City may monitor and evaluate Contractor progress and performance to assure that the terms of this agreement are being satisfactorily met. Contractor shall cooperate with City relating to such monitoring and evaluation.

X. Independence of Recipient

Contractor is not the agent or employee of City. Contractor is solely responsible for its acts and the acts of its agents, employees and subcontractors.

XI. Conflict of Interest

Contractor agrees that it does not have any undisclosed influence or relationship with City staff regarding the award or performance of this contract.

XII. Entire Agreement

The provisions as set forth in Items I, and all attachments of this agreement constitute the entire agreement between the parties.

IN WITNESS WHEREOF, the undersigned enter into this agreement.

Date: 5/12/20

Glacier Snow Management Company

By: DON NElson

Its:

Date:	
	CITY OF FARGO, North Dakota, a North Dakota Municipal Corporation
	Dr. Timothy J. Mahoney, Mayor
ATTEST:	
Steve Sprague, City Auditor	

Glacier Mowing		
	Glacier Snow	——————————————————————————————————————
Location	Lawn Maintenance Unit Price \$	Weed Control Unit Price
Riverwood Addition		
4633 Riverwood Drive North	\$22.00	\$51.00
4525 Riverwood Drive North	\$22.00	\$51.00
4477 Riverwood Drive North	\$22.00	\$51.00
	\$66.00	\$153.00
Red River Addition		
3953 10th Street N.	\$11.00	\$51.00
3913 10th Street N.	\$11.00	\$51.00
3845 10th Street N.	\$11.00	\$51.00
3753 10th Street N.	\$11.00	\$51.00
3733 10th Street N.	\$11.00	\$51.00
3731 10th Street N.	\$11.00	\$51.00
3729 10th Street N.	\$11.00	\$51.00
2727 10th Ctroot N	\$11.00	\$51.00
3727 10th Street N.		
3725 10th Street N.	\$11.00	\$51.00
3725 10th Street N. 3715P 10th Street N.	\$11.00 \$11.00 \$110.00	
3725 10th Street N. 3715P 10th Street N. Broadway North 1st Addit	\$11.00 \$11.00 \$110.00	\$51.00 \$51.00 \$510.00
3725 10th Street N. 3715P 10th Street N. Broadway North 1st Addit 665 Royal Oaks Drive North	\$11.00 \$11.00 \$110.00	\$51.00 \$51.00 \$510.00 \$70.00
3725 10th Street N. 3715P 10th Street N. Broadway North 1st Addit 665 Royal Oaks Drive North 683 Royal Oaks Drive North	\$11.00 \$11.00 \$110.00 \$23.50 \$23.50	\$51.00 \$51.00 \$510.00 \$70.00 \$45.00
3725 10th Street N. 3715P 10th Street N. Broadway North 1st Addit 665 Royal Oaks Drive North 683 Royal Oaks Drive North 701 Royal Oaks Drive North	\$11.00 \$11.00 \$110.00 \$23.50 \$23.50 \$23.50	\$51.00 \$51.00 \$510.00 \$70.00 \$45.00 \$67.00
3725 10th Street N. 3715P 10th Street N. Broadway North 1st Addit 665 Royal Oaks Drive North 683 Royal Oaks Drive North	\$11.00 \$11.00 \$110.00 \$23.50 \$23.50	\$51.00 \$51.00 \$510.00 \$70.00 \$45.00 \$67.00 \$55.00
3725 10th Street N. 3715P 10th Street N. Broadway North 1st Addit 665 Royal Oaks Drive North 683 Royal Oaks Drive North 701 Royal Oaks Drive North 709 Royal Oaks Drive North 747 Royal Oaks Drive North	\$11.00 \$11.00 \$110.00 \$23.50 \$23.50 \$23.50 \$23.50	\$51.00 \$51.00 \$510.00 \$70.00 \$45.00 \$67.00 \$55.00 \$45.00
3725 10th Street N. 3715P 10th Street N. Broadway North 1st Addit 665 Royal Oaks Drive North 683 Royal Oaks Drive North 701 Royal Oaks Drive North 709 Royal Oaks Drive North	\$11.00 \$11.00 \$110.00 \$23.50 \$23.50 \$23.50 \$23.50 \$23.50 \$23.50	\$51.00 \$51.00 \$510.00 \$70.00 \$45.00 \$67.00 \$55.00
3725 10th Street N. 3715P 10th Street N. Broadway North 1st Addit 665 Royal Oaks Drive North 683 Royal Oaks Drive North 701 Royal Oaks Drive North 709 Royal Oaks Drive North 747 Royal Oaks Drive North 749 Royal Oaks Drive North 749 Royal Oaks Drive North 749 Royal Oaks Drive North	\$11.00 \$11.00 \$110.00 \$110.00 \$23.50 \$23.50 \$23.50 \$23.50 \$23.50 \$23.50	\$51.00 \$51.00 \$510.00 \$510.00 \$70.00 \$45.00 \$67.00 \$55.00 \$45.00 \$45.00
3725 10th Street N. 3715P 10th Street N. Broadway North 1st Addit 665 Royal Oaks Drive North 683 Royal Oaks Drive North 701 Royal Oaks Drive North 709 Royal Oaks Drive North 747 Royal Oaks Drive North 749 Royal Oaks Drive North 749 Royal Oaks Drive North 749 Royal Oaks Drive North 741 Royal Oaks Drive North 742 Royal Oaks Drive North 743 Royal Oaks Drive North 744 Royal Oaks Drive North	\$11.00 \$11.00 \$110.00 \$110.00 \$23.50 \$23.50 \$23.50 \$23.50 \$23.50 \$23.50 \$117.50	\$51.00 \$51.00 \$510.00 \$510.00 \$70.00 \$45.00 \$67.00 \$55.00 \$45.00 \$45.00
3725 10th Street N. 3715P 10th Street N. Broadway North 1st Addit 665 Royal Oaks Drive North 683 Royal Oaks Drive North 701 Royal Oaks Drive North 709 Royal Oaks Drive North 747 Royal Oaks Drive North 749 Royal Oaks Drive North 749 Royal Oaks Drive North 749 Royal Oaks Drive North	\$11.00 \$11.00 \$110.00 \$110.00 \$23.50 \$23.50 \$23.50 \$23.50 \$23.50 \$23.50 \$117.50	\$51.00 \$51.00 \$510.00 \$70.00 \$45.00 \$67.00 \$55.00 \$45.00 \$45.00 \$327.00
3725 10th Street N. 3715P 10th Street N. Broadway North 1st Addit 665 Royal Oaks Drive North 683 Royal Oaks Drive North 701 Royal Oaks Drive North 709 Royal Oaks Drive North 747 Royal Oaks Drive North 749 Royal Oaks Drive North 749 Royal Oaks Drive North 749 Royal Oaks Drive North 741 Royal Oaks Drive North 742 Royal Oaks Drive North 743 Royal Oaks Drive North 744 Royal Oaks Drive North	\$11.00 \$11.00 \$110.00 \$110.00 \$23.50 \$23.50 \$23.50 \$23.50 \$23.50 \$23.50 \$117.50	\$51.00 \$51.00 \$510.00 \$510.00 \$70.00 \$45.00 \$67.00 \$55.00 \$45.00 \$45.00
3725 10th Street N. 3715P 10th Street N. Broadway North 1st Addit 665 Royal Oaks Drive North 683 Royal Oaks Drive North 701 Royal Oaks Drive North 709 Royal Oaks Drive North 747 Royal Oaks Drive North 748 Royal Oaks Drive North 749 Royal Oaks Drive North 749 Royal Oaks Drive North 10th Avenue N. 10th Street N. University Drive	\$11.00 \$110.00 \$110.00 \$110.00 \$23.50 \$23.50 \$23.50 \$23.50 \$23.50 \$117.50 \$39.50 \$39.50 \$79.00	\$51.00 \$51.00 \$510.00 \$70.00 \$45.00 \$67.00 \$55.00 \$45.00 \$45.00 \$327.00
3725 10th Street N. 3715P 10th Street N. Broadway North 1st Addit 665 Royal Oaks Drive North 683 Royal Oaks Drive North 701 Royal Oaks Drive North 709 Royal Oaks Drive North 747 Royal Oaks Drive North 749 Royal Oaks Drive North 749 Royal Oaks Drive North 749 Royal Oaks Drive North 10th Avenue N. 10th Street N. University Drive	\$11.00 \$110.00 \$110.00 \$110.00 \$110.00 \$110.00 \$23.50 \$23.50 \$23.50 \$23.50 \$23.50 \$117.50 \$39.50 \$39.50 \$79.00	\$51.00 \$510.00 \$510.00 \$70.00 \$45.00 \$67.00 \$55.00 \$45.00 \$45.00 \$327.00
3725 10th Street N. 3715P 10th Street N. Broadway North 1st Addit 665 Royal Oaks Drive North 683 Royal Oaks Drive North 701 Royal Oaks Drive North 709 Royal Oaks Drive North 747 Royal Oaks Drive North 749 Royal Oaks Drive North 749 Royal Oaks Drive North 749 Royal Oaks Drive North University Drive Bison Village 32nd Avenue N/9 1/2 Street	\$11.00 \$110.00 \$110.00 \$110.00 \$23.50 \$23.50 \$23.50 \$23.50 \$23.50 \$117.50 \$39.50 \$39.50 \$79.00	\$51.00 \$51.00 \$510.00 \$70.00 \$45.00 \$67.00 \$55.00 \$45.00 \$45.00 \$327.00
3725 10th Street N. 3715P 10th Street N. Broadway North 1st Addit 665 Royal Oaks Drive North 683 Royal Oaks Drive North 701 Royal Oaks Drive North 709 Royal Oaks Drive North 747 Royal Oaks Drive North 749 Royal Oaks Drive North 749 Royal Oaks Drive North 749 Royal Oaks Drive North 40th Avenue N. 10th Street N. University Drive Bison Village 32nd Avenue N/9 1/2 Street Edgewood Estates	\$11.00 \$110.00 \$110.00 \$110.00 \$23.50 \$23.50 \$23.50 \$23.50 \$23.50 \$117.50 \$39.50 \$39.50 \$79.00	\$51.00 \$510.00 \$510.00 \$70.00 \$45.00 \$67.00 \$55.00 \$45.00 \$45.00 \$327.00
3725 10th Street N. 3715P 10th Street N. Broadway North 1st Addit 665 Royal Oaks Drive North 683 Royal Oaks Drive North 701 Royal Oaks Drive North 709 Royal Oaks Drive North 747 Royal Oaks Drive North 749 Royal Oaks Drive North 749 Royal Oaks Drive North 749 Royal Oaks Drive North University Drive Bison Village 32nd Avenue N/9 1/2 Street	\$11.00 \$110.00 \$110.00 \$110.00 \$110.00 \$110.00 \$23.50 \$23.50 \$23.50 \$23.50 \$23.50 \$117.50 \$39.50 \$39.50 \$79.00	\$51.00 \$510.00 \$510.00 \$70.00 \$45.00 \$67.00 \$55.00 \$45.00 \$45.00 \$327.00

32nd Ave	nue NE/Eagle Street	\$21.70 \$21.70	\$0.00
		321./U	JU.UU
	vood 1st Addition		
	Street North	\$12.10	\$30.00
	Street North	\$12.10	\$30.00
2925 2nd	Street North	\$12.10	\$30.00
2926 2nd	Street North	\$12.10	\$30.00
		\$48.40	\$120.00
Wood	crest Addition		
160 North	Woodcrest Drive N.	\$17.60	\$82.00
166 North	Woodcrest Drive N.	\$17.60	\$82.00
173 South	Woodcrest Drive N.	\$17.60	\$190.00
179 South	Woodcrest Drive N.	\$17.60	\$82.00
192 North	Woodcrest Drive North	\$17.60	\$82.00
198 North	Woodcrest Drive North	\$17.60	\$82.00
	Woodcrest Drive North	\$17.60	\$82.00
-		\$123.20	\$682.00
	wood Addition land Drive North	\$6.60	\$21.00
-	and Drive North	\$6.60	\$21.00
	nd Drive North	\$6.60	\$21.00
	and Drive North	\$6.60	\$21.00
	and Drive North	\$6.60	\$21.00
	and Drive North	\$6.60	\$21.00
	and Drive North	\$6.60	\$21.00
	and Drive North	\$6.60	\$21.00
	and Drive North	\$6.60	\$21.00
	and Drive North	\$6.60	\$21.00
	and Drive North	\$6.60	\$21.00
	and Drive North	\$6.60	\$21.00
	and Drive North	\$6.60	\$21.00
	and Drive North	\$6.60	\$21.00
	and Drive North	\$6.60	\$21.00
	and Drive North	\$6.60	\$21.00
	and Drive North	\$6.60	\$21.00
	and Drive North	\$6.60 \$6.60	\$21.00
1625 Elm 9	nd Drive North		\$21.00
		\$6.60	\$21.00
1619 Elm 9		\$6.60	\$21.00
1613 Flore		\$6.60	\$21.00
1613 Elm 9	אוופפו	\$6.60	\$21.00 \$21.00
1607 Elm S			57 1.00
1607 Elm 5	Street (Boulevard Only)	\$6.60	
1607 Elm 5 1601 Elm 5 1519 Elm 5	Street (Boulevard Only) Street (Boulevard Only)	\$6.60	\$21.00
1607 Elm 5 1601 Elm 5 1519 Elm 5	Street (Boulevard Only)		

61	1330 Elm Street	\$9.90	\$27.00
62	1326 Elm Street	\$9.90	\$27.00
63	1322 Elm Street	\$9.90	\$27.00
64	1318 Elm Street	\$9.90	\$27.00
65	1314 Elm Street	\$9.90	\$27.00
66	1313 Elm Street	\$9.90	\$27.00
6 7	1341 Oak Street	\$9.90	\$27.00
68	1333 Oak Street	\$9.90	\$27.00
		\$79.20	\$216.00
	Bernard Holes 2nd		
59	1367 Elm Circle	\$9.90	\$95.00
		\$9.90	\$95.00
	Oak Grove Addition		
70	723 North River Road	\$5.50	\$17.00
71	724 North River Road	\$5.50	\$17.00
72	16 North Terrace	\$5.50	\$17.00
73	18 North Terrace	\$5.50	\$17.00
74	24 North Terrace	\$5.50	\$17.00
75	26 North Terrace	\$5.50	\$17.00
6	40 North Terrace	\$5.50	\$17.00
77	42 North Terrace	\$5.50	\$17.00
8	44 North Terrace	\$5.50	\$17.00
79	46 North Terrace	\$5.50	\$17.00
30	60 North Terrace	\$5.50	\$17.00
31	62 North Terrace	\$5.50	\$17.00
2	64 North Terrace	\$5.50	\$17.00
33	66 North Terrace	\$5.50	\$17.00
4	68 North Terrace	\$5.50	\$17.00
5	70 North Terrace	\$5.50	\$17.00
6	135 South Terrace	\$5.50	\$17.00
7	129 South Terrace	\$5.50	\$17.00
8	125 South Terrace	\$5.50	\$17.00
	99 South Terrace	\$5.50	\$17.00
0	95 South Terrace	\$5.50	\$17.00
1	93 South Terrace	\$5.50	\$17.00
2	87 South Terrace	\$5.50	\$17.00
3	83 South Terrace	\$5.50	\$17.00
4	79 South Terrace	\$5.50	\$17.00
5	63 South Terrace	\$5.50	\$17.00
6	53 South Terrace	\$5.50	\$17.00
7	49 South Terrace	\$5.50	\$17.00
8	45 South Terrace	\$5.50	\$17.00
9	41 South Terrace	\$5.50	\$17.00
00	37 South Terrace	\$5.50	\$17.00
	33 South Terrace	\$5.50	\$17.00
	31 South Terrace	\$5.50	\$17.00
	27 South Terrace	\$5.50	\$17.00
04	23 South Terrace	\$5.50	\$17.00
05	17 South Terrace	\$5.50	\$17.00

9 Lower Terrace	\$5.50	\$17.00
6th Avenue N. & Elm Street (Island)	\$5.50	\$17.00
	\$209.00	\$646.00
Goldberg 1st		
38th Street N./12th Avenue (North)	\$55.00	
38th Street N./12th Avenue (South)	\$182.00	
	\$237.00	\$0.00
Goldberg 2nd		
40th Street N./15th Avenue (Islands)	\$35.00	
	\$35.00	\$0.00
Sheyenne Industrial		
4630 15th Avenue N.	\$35.00	
3	\$35.00	\$0.00
MNPF Addition		
1600 7th Avenue N. (North)	\$20.00	
1600 7th Avenue N. (South)	\$20.00	
2109 3rd Avenue N.	\$20.00	
20th Street N./19th Street N.	\$20.00	
	\$80.00	\$0.00
A		
ALDECODE AUDITION		
Arnesons Addition 319 18th Street S.	\$6.60	\$20.00
	\$6.60 \$6.60	\$20.00 \$20.00
319 18th Street S.		
319 18th Street S.	\$6.60	\$20.00
319 18th Street S. 321 18th Street S.	\$6.60	\$20.00
319 18th Street S. 321 18th Street S. Woodruffs Addition	\$6.60 \$13.20	\$20.00 \$40.00
319 18th Street S. 321 18th Street S. Woodruffs Addition 321 10th Avenue South	\$6.60 \$13.20 \$12.10	\$20.00 \$40.00 \$28.00
319 18th Street S. 321 18th Street S. Woodruffs Addition 321 10th Avenue South 1114 4th Street South	\$13.20 \$13.20 \$12.10 \$12.10 \$12.10 \$12.10	\$20.00 \$40.00 \$28.00 \$28.00
319 18th Street S. 321 18th Street S. Woodruffs Addition 321 10th Avenue South 1114 4th Street South 1118 4th Street South	\$6.60 \$13.20 \$12.10 \$12.10 \$12.10	\$20.00 \$40.00 \$28.00 \$28.00 \$28.00
319 18th Street S. 321 18th Street S. Woodruffs Addition 321 10th Avenue South 1114 4th Street South 1118 4th Street South	\$13.20 \$13.20 \$12.10 \$12.10 \$12.10 \$12.10	\$20.00 \$40.00 \$28.00 \$28.00 \$28.00 \$28.00
319 18th Street S. 321 18th Street S. Woodruffs Addition 321 10th Avenue South 1114 4th Street South 1118 4th Street South 1124 4th Street South	\$13.20 \$13.20 \$12.10 \$12.10 \$12.10 \$12.10	\$20.00 \$40.00 \$28.00 \$28.00 \$28.00 \$28.00
319 18th Street S. 321 18th Street S. Woodruffs Addition 321 10th Avenue South 1114 4th Street South 1118 4th Street South 1124 4th Street South Westfield 1st	\$13.20 \$13.20 \$12.10 \$12.10 \$12.10 \$12.10 \$48.40	\$20.00 \$40.00 \$28.00 \$28.00 \$28.00 \$28.00
319 18th Street S. 321 18th Street S. Woodruffs Addition 321 10th Avenue South 1114 4th Street South 1118 4th Street South 1124 4th Street South Westfield 1st 4680 10th Avenue S. /1004 47th Street S.	\$13.20 \$13.20 \$12.10 \$12.10 \$12.10 \$12.10 \$48.40	\$20.00 \$40.00 \$28.00 \$28.00 \$28.00 \$28.00 \$112.00
319 18th Street S. 321 18th Street S. Woodruffs Addition 321 10th Avenue South 1114 4th Street South 1118 4th Street South 1124 4th Street South Westfield 1st	\$13.20 \$13.20 \$12.10 \$12.10 \$12.10 \$12.10 \$48.40	\$20.00 \$40.00 \$28.00 \$28.00 \$28.00 \$28.00 \$112.00
319 18th Street S. 321 18th Street S. Woodruffs Addition 321 10th Avenue South 1114 4th Street South 1118 4th Street South 1124 4th Street South Westfield 1st 4680 10th Avenue S. /1004 47th Street S. Scheel's All Sport	\$13.20 \$13.20 \$12.10 \$12.10 \$12.10 \$12.10 \$48.40 \$74.50	\$20.00 \$40.00 \$28.00 \$28.00 \$28.00 \$28.00 \$112.00
319 18th Street S. 321 18th Street S. Woodruffs Addition 321 10th Avenue South 1114 4th Street South 1118 4th Street South 1124 4th Street South Westfield 1st 4680 10th Avenue S. /1004 47th Street S. Scheel's All Sport 4755 16th Avenue S.	\$13.20 \$13.20 \$12.10 \$12.10 \$12.10 \$12.10 \$48.40 \$74.50 \$74.50	\$20.00 \$40.00 \$28.00 \$28.00 \$28.00 \$112.00
319 18th Street S. 321 18th Street S. Woodruffs Addition 321 10th Avenue South 1114 4th Street South 1118 4th Street South 1124 4th Street South Westfield 1st 4680 10th Avenue S. /1004 47th Street S. Scheel's All Sport	\$13.20 \$13.20 \$12.10 \$12.10 \$12.10 \$12.10 \$48.40 \$74.50 \$74.50	\$20.00 \$40.00 \$28.00 \$28.00 \$28.00 \$112.00

\$31.50 \$63.50 \$63.50 \$12.10	\$0.00 \$41.00 \$41.00 \$41.00 \$41.00 \$41.00 \$41.00 \$41.00 \$41.00 \$41.00 \$41.00 \$41.00 \$41.00 \$41.00 \$41.00 \$41.00 \$41.00
\$12.10 \$12.10	\$41.00 \$41.00 \$41.00 \$41.00 \$41.00 \$41.00 \$41.00 \$41.00 \$41.00 \$41.00 \$41.00 \$41.00 \$41.00 \$41.00 \$41.00 \$41.00 \$41.00
\$12.10 \$12.10	\$41.00 \$41.00 \$41.00 \$41.00 \$41.00 \$41.00 \$41.00 \$41.00 \$41.00 \$41.00 \$41.00 \$41.00 \$41.00 \$41.00 \$41.00 \$41.00 \$41.00
\$12.10 \$12.10	\$41.00 \$41.00 \$41.00 \$41.00 \$41.00 \$41.00 \$41.00 \$41.00 \$41.00 \$41.00 \$41.00 \$41.00 \$41.00 \$41.00 \$41.00 \$41.00 \$41.00
\$12.10 \$12.10 \$12.10 \$12.10 \$12.10 \$12.10 \$12.10 \$12.10 \$12.10 \$12.10 \$12.10 \$12.10 \$12.10 \$12.10 \$12.10 \$12.10 \$12.10 \$12.10 \$12.10	\$41.00 \$41.00 \$41.00 \$41.00 \$41.00 \$65.00 \$41.00 \$41.00 \$41.00 \$41.00 \$41.00 \$41.00 \$41.00 \$41.00 \$41.00 \$41.00 \$41.00
\$12.10 \$12.10 \$12.10 \$12.10 \$12.10 \$12.10 \$12.10 \$12.10 \$12.10 \$12.10 \$12.10 \$12.10 \$12.10 \$12.10 \$12.10 \$12.10 \$12.10 \$12.10 \$12.10 \$12.10	\$41.00 \$41.00 \$41.00 \$41.00 \$41.00 \$65.00 \$41.00 \$41.00 \$41.00 \$41.00 \$41.00 \$41.00 \$41.00 \$41.00 \$41.00 \$41.00 \$41.00
\$12.10 \$12.10 \$12.10 \$12.10 \$12.10 \$12.10 \$12.10 \$12.10 \$12.10 \$12.10 \$12.10 \$12.10 \$12.10 \$12.10 \$12.10 \$12.10 \$12.10 \$12.10	\$41.00 \$41.00 \$41.00 \$41.00 \$65.00 \$41.00 \$41.00 \$41.00 \$41.00 \$41.00 \$41.00 \$41.00 \$41.00 \$41.00 \$41.00 \$41.00
\$12.10 \$12.10 \$12.10 \$12.10 \$12.10 \$12.10 \$12.10 \$12.10 \$12.10 \$12.10 \$12.10 \$12.10 \$12.10 \$12.10 \$12.10 \$12.10 \$12.10	\$41.00 \$41.00 \$41.00 \$65.00 \$41.00 \$41.00 \$41.00 \$41.00 \$41.00 \$41.00 \$41.00 \$41.00 \$41.00 \$41.00 \$41.00
\$12.10 \$12.10 \$12.10 \$12.10 \$12.10 \$12.10 \$12.10 \$12.10 \$12.10 \$12.10 \$12.10 \$12.10 \$12.10 \$12.10 \$12.10 \$12.10	\$41.00 \$41.00 \$65.00 \$41.00 \$41.00 \$41.00 \$41.00 \$41.00 \$41.00 \$41.00 \$41.00 \$41.00 \$41.00 \$41.00
\$12.10 \$12.10 \$12.10 \$12.10 \$12.10 \$12.10 \$12.10 \$12.10 \$12.10 \$12.10 \$12.10 \$12.10 \$12.10 \$12.10	\$41.00 \$65.00 \$41.00 \$41.00 \$41.00 \$41.00 \$41.00 \$41.00 \$41.00 \$41.00 \$41.00 \$41.00 \$41.00
\$12.10 \$12.10 \$12.10 \$12.10 \$12.10 \$12.10 \$12.10 \$12.10 \$12.10 \$12.10 \$12.10 \$12.10	\$65.00 \$41.00 \$41.00 \$41.00 \$41.00 \$41.00 \$41.00 \$41.00 \$41.00 \$41.00 \$41.00 \$41.00
\$12.10 \$12.10 \$12.10 \$12.10 \$12.10 \$12.10 \$12.10 \$12.10 \$12.10 \$12.10 \$12.10	\$41.00 \$41.00 \$41.00 \$41.00 \$41.00 \$41.00 \$41.00 \$41.00 \$41.00 \$41.00 \$41.00
\$12.10 \$12.10 \$12.10 \$12.10 \$12.10 \$12.10 \$12.10 \$12.10 \$12.10 \$12.10	\$41.00 \$41.00 \$41.00 \$41.00 \$41.00 \$41.00 \$41.00 \$41.00 \$41.00 \$41.00
\$12.10 \$12.10 \$12.10 \$12.10 \$12.10 \$12.10 \$12.10 \$12.10 \$12.10	\$41.00 \$41.00 \$41.00 \$41.00 \$41.00 \$41.00 \$41.00 \$41.00 \$55.00 \$41.00
\$12.10 \$12.10 \$12.10 \$12.10 \$12.10 \$12.10 \$12.10 \$12.10	\$41.00 \$41.00 \$41.00 \$41.00 \$41.00 \$41.00 \$55.00 \$41.00
\$12.10 \$12.10 \$12.10 \$12.10 \$12.10 \$12.10 \$12.10	\$41.00 \$41.00 \$41.00 \$41.00 \$41.00 \$55.00 \$41.00
\$12.10 \$12.10 \$12.10 \$12.10 \$12.10 \$12.10	\$41.00 \$41.00 \$41.00 \$41.00 \$55.00 \$41.00
\$12.10 \$12.10 \$12.10 \$12.10 \$12.10	\$41.00 \$41.00 \$41.00 \$55.00 \$41.00
\$12.10 \$12.10 \$12.10 \$12.10	\$41.00 \$41.00 \$55.00 \$41.00
\$12.10 \$12.10 \$12.10	\$41.00 \$55.00 \$41.00
\$12.10 \$12.10	\$55.00 \$41.00
\$12.10	\$41.00
\$12.10	
	\$41.00
\$12.10	\$41.00
\$12.10	\$41.00
\$12.10	\$41.00
\$266.20	\$940.00
\$18.00	
\$29.00	
\$104.50	
\$121.75	
\$273.25	\$0.00
¢7.70	¢42.00
	\$42.00
	\$42.00
	\$42.00
	\$42.00
	\$42.00
	\$42.00 \$42.00
	\$29.00 \$104.50 \$121.75

510 Southwood Drive	\$7.70		\$42.00
59 Southwood Drive Islands (6 Total)	\$7.70		\$42.00 \$42.00
1100 Block 28th Avenue S. (Island)	\$7.70	00 Block 28th Avenue S. (Island)	
1100 Block 28th Avenue S. (Island)	\$7.70	00 Block 28th Avenue S. (Island)	\$672.00
1100 Block 28th Avenue S. (Island)		00 Block 28th Avenue S. (Island)	\$672.00
	\$7.70		\$672.00
University Drive	\$7.70		\$672.00
	\$7.70	niversity Drive	\$672.00
University Drive	\$7.70 \$123.20	niversity Drive niversity Drive 21st Ave - 24th Ave	\$672.00
University Drive University Drive 21st Ave - 24th Ave	\$7.70 \$123.20 \$81.00	Iniversity Drive Drive 21st Ave - 24th Ave Tunnel North/South	\$672.00

CONSULTANT SELECTION COMMITTEE



Requesting: CONSULTING ENGINEERING SERVICES

Proposal Improvement District No. BR-22-A0

Location: 32nd Ave S – 32nd St to University Dr

Date of Hearing: 5/11/2020

Requested Services: Environmental Clearance, Prelim Design, Final Plans, & Construction Administration

Routing	<u>Date</u>	
City Commission	5/18/2020	Proposals were received from the
Consultant File		following Consultants for this project:
Project File	X	Houston Engineering
Petitioners	-	Apex Engineering Group
Selection Committee	X	KLJ

The Selection Committee evaluated proposals based on the criteria outlined within the RFP:

Selection Criteria	Points
Understanding of Project Objectives	10
Project Team's Experience with Similar Sized Projects	25
Project Team's Past Performance on Other Local Projects	25
Expertise of the Technical and Professional Staff assigned to Project	25
Cost Proposal	<u>15</u>
	100

This proposed project will reconstruct 32nd Ave South between 32nd St and University Drive. Engineering requested proposals from interested firms to provide Preliminary Engineering, Environmental Clearance for Federal Funds, Final Plans, and Construction Inspection. Preliminary Engineering, Environmental Clearance, and Public Involvement for the entire portion between 32nd St and University, Final Design Plans and Construction Administration to bid and build the section between 32nd St and approximately 22nd St. The total to complete all of this work is \$1,607,106. It is requested that the entire amount be authorized and Engineering would contract with the consultant in phases. Phase 1 would be Preliminary Engineering, Public Involvement, and Environmental Clearance at a cost of \$232,450. Phase 2 would be Final Plans with an estimated cost of \$283,866 and would be contracted at a later date. Phase 3 would be Construction Administration with an estimated cost of \$1,090,790 and would be contracted about the time the project is bid. The portion between 32nd St and 22nd St is scheduled for 2022 and the portion between 22nd St and University is scheduled for 2024. The Final Plans and Contract Administration for the 2024 construction could be advertised at a later date or negotiated with this Consultant.

The purpose of this project is to reconstruct the roadway and correct pavement deficiencies on a roadway that is over 30 years old, upgrade the storm sewer, line or replace sanitary sewer, and replace a portion of the water main that is outdated. Pedestrian safety is a concern on this stretch of road along with new ADA crossings. Public Works is performing a video inspection on the existing sanitary and storm sewer to determine the most cost effective method to rehabilitate or replace these City Utilities. The current storm sewer configuration causes some issues with manhole lids getting lifted off the manholes during heavy rainfall events. Upsizing storm sewer and detention might be a part of the project. A separate project to address the lift station at the storm sewer outfall will be developed in the future. The intersections along the corridor will be evaluated to determine the best layout and control to provide access but in a safe manner.

Staff met on May 11, 2020 to review proposals submitted for the project and selected Apex Engineering Group as the preferred firm for the project. The cost for this work is estimated to be \$1,607,106.

Page 88

Selection Committee ROA Improvement District No. BR-22-A0 5/11/2020 -- Page 2

RECOMMENDED MOTION

COMMITTEE

Concur with the Consultant Selection Committee and recommend contract award for consulting services to Apex Engineering.

PROJECT FINANCING INFORMATION:

Following review of the proposals and interviews, the Selection Committee ranked the firms for selection of the preferred consultant. The Committee then tabulated Committee member proposal rankings. Based on the tabulated ranking, the Committee selected Apex Engineering as the preferred firm for the project, for a total of \$1,607,106.

Tom Knakmuhs, Assistant City Engineer
Brenda Derrig, City Engineer
Jeremy Gorden, Division Engineer - Transportation
Jason Leonard, Civil Engineer II – Construction

Kevin Gorder, Division Engineer - Engineering Services

Present	Yes	No	Unanimous
			V
V	V		
V	V	1	
V	V		
V	V	****	
V	V	T	

Kevin Gorder, PE

Engineering Services Division Engineer

C: Rick Gunderson (HEI), Josh Olson (Apex), Travis Wieber (KLJ)

Attachment

BR-22-A0 Consulant Score Summary

		Understanding	Past Performance	Related Experience	Staff Expertise	Cost	Total
Reviewer #1	Apex	9	24	24	22	14	93
	Houston	9	23	22	21	15	90
	KLJ	10	24	24	23	10	91
Reviewer #2	Apex	9	23	24	22	14	92
	Houston	9	22	23	22	15	91
	KLJ	10	23	23	22	10	88
Reviewer #3	Apex	8	24	24	25	15	96
	Houston	8	21	22	24	15	90
	KLJ	10	24	24	25	10	93
Reviewer #4	Apex	9	25	25	25	15	99
	Houston	8	23	25	24	15	95
	KLJ	10	25	25	25	10	95
Reviewer #5	Apex	9	23	24	23	14	93
	Houston	8	23	23	23	15	92
	K⊔	10	23	24	23	10	90
				Apex	473		

 Apex
 473

 Houston
 458

 KLJ
 457

(20)

REPORT OF ACTION

PUBLIC WORKS PROJECTS EVALUATION COMMITTEE

Improvement District No.

BR-20-C0

Type: Change Order #1

Location:

3 Ave N - Univ Dr to 10 St, 11 St - 2 Ave N

Date of Hearing:

5/11/2020

to 4 Ave N, 12 St – 3 Ave N to 4 Ave N

Routing

City Commission

PWPEC File Project File <u>Date</u>

5/18/2020

Scott Olson

The Committee reviewed the accompanying correspondence from Project Manager, Scott Olson, regarding Change Order #1 submitted by Apex Engineering in the amount of \$23,638.00 for additional work as requested.

Staff is recommending approval of Change Order #1 in the amount of \$23,638.00, bringing the total contract amount to \$258,838.00.

On a motion by Bruce Grubb, seconded by Kent Costin, the Committee voted to recommend approval of Change Order #1.

RECOMMENDED MOTION

Concur with the recommendations of PWPEC and approve Change Order #1 in the amount of \$23,638.00 to Apex Engineering.

PROJECT FINANCING INFORMATION:

Recommended source of funding for project: State, Utility, Sales Tax & Special Assessments

Developer meets City policy for payment of delinquent specials Agreement for payment of specials required of developer 50% escrow deposit required Yes No N/A N/A N/A

Unanimous

14

COMMITTEE

Tim Mahoney, Mayor

Nicole Crutchfield, Director of Planning

Steve Dirksen, Fire Chief

Bruce Grubb, City Administrator

Ben Dow, Director of Operations

Steve Sprague, City Auditor

Brenda Derrig, City Engineer

Kent Costin, Finance Director

ATTEST:

Brenda E. Derrig, P.E.

City Engineer

Present

14

17

1

7

17

1

J~~

1

Yes

17

17

17

1

]7

7

17

V

No

]"

厂

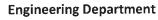
7--

ا ا

1

C:

Kristi Olson





225 4th Street North

Fargo, ND 58102 Phone: 701.241.1545 | Fax: 701.241.8101

Email feng@FargoND.gov

www.FargoND.gov

Memorandum

To:

Members of PWPEC

From:

Scott Olson, Project Engineer

Date:

March 13, 2020

Re:

Consultant Services #BR-20-C0 - Change Order # 1

Background:

Apex Engineering (Apex) was the design consultant for Improvement District #BR-20-C1. The original contract amount to complete the design and assist on design items during construction was \$235,200.00. With revisions requested by the City and an Addendum required during the bidding process, the original contract amount was exceeded.

To account for the revisions required through design and potential design assistance needed during construction Apex is requesting an additional \$23,638.00 as broken out below:

- Design \$12,808
- Construction Support \$10,830

Recommended Motion:

Approve the described Change Order #1 in the amount of \$23,638.00 bringing the total contract amount to \$258,838.00.

SEO/klb Attachment

C: Thomas Knakmuhs



Water | Transportation | Municipal | Facilities

701.373.7980 4733 Amber Valley Parkway Fargo, ND 58104

Engineering Services Agreement Amendment No. 1 City of Fargo Project No. BR-20-C1

Project:

3rd Ave N from University Drive N to 10th St N, 12th St N from 3rd Ave N to 4th Ave N, 11th St N from 2nd Ave

N to 4th Ave N

City of Fargo Project No. BR-20-C1 Apex Project No. 19.103.0104

Client:

City of Fargo (Engineering Department)

Attn: Tom Knakmuhs, PE Assistant City Engineer

Background/Description of Work:

Apex Engineering Group, Inc. was hired by the City of Fargo to provide engineering services for the above project on August 27, 2019. The following Scope of Services tasks are added or expanded with this Amendment request:

Street design changes: At the 30% plan review meeting on 10/02/2019, the City requested that curb
bulb-outs be added to the 11th St N and 12th St N intersections on 3rd Ave N. At the 95% plan review
meeting on 11/25/2019, the City directed Apex to design vertical curves for the street profile high
and low points. These changes increased the complexity of the street design beyond the original
scope. Amended Task = 5.06

The addition of curb bulb-outs also increased the complexity of the storm sewer design. The original scope assumed 16 total storm sewer structures would be replaced in their existing locations. Because curb bulb-outs were added, the existing drainage system needed to be redesigned and inlets needed to be relocated. The final design included 24 total storm sewer structures with 9 being replaced in their original location and 15 being installed in new locations. The inlets in new locations required profile/invert design that was not anticipated as part of the original scope. *Amended Tasks = 5.04, 5.05*

The City also directed Apex to prepare cross section plan sheets to include in the final plans. This work was not included in the original scope. *Amended Task = 5.12*

• Watermain changes & project limits: Comments were received from the City Mains & Hydrants Department on 01/14/2020, after final plans had been submitted. This included extending the project limits into the intersection of 2nd Ave N and 11th St N to replace watermain through the intersection. The additional work to design the watermain replacement, including pavement removal and replacement and additional traffic control, was not included in the original scope of work. Additional time was required for resubmittal of the final plans to address late comments. Amended Tasks = 5.03, 5.05, 5.06, 5.09, 5.14, 5.15

The additional scope and cost for these added or expanded tasks are represented in the following attachments:

- 1. Attachment #1 Scope of Services for Amendment No. 1
- 2. Attachment #2 Fee Estimate for Amendment No. 1

Fee Amendment Request:

The total fee for work completed as part of this Amendment:

Amendment No. 1 = \$23,638

The above described work has already been completed and the design phase has concluded. The fee requested will allow remaining budget to complete Task 6.0 Construction Support / Engineer of Record as originally included in the Scope of Services.

Contract Terms & Conditions:

Apex Engineering Group, Inc. ("Consultant") hereby proposes, and the City of Fargo ("City") hereby authorizes, the above described Amendment No. 1 and additional services described herein, including attachments, to be completed under the same Terms & Conditions of the Original Agreement signed by both parties and approved by the City of Fargo on August 27, 2019.

Consultant:
Signature: Nattle T. Kille
Matthew T. Kinsella
Title: Vice President
Date: 2-26-20

Attachment #1

Amendment No. 1 - Scope of Services for 3rd Ave N - University Drive to 10th St N. 12^{th} St N - 3^{rd} Ave N to 4^{th} Ave N. and 11th St - 2nd Ave N to 4th Ave N **Engineering Contract # BR-20-C0** Improvement District # BR-20-C1

Apex Engineering Group, Inc. **Client: City of Fargo**

AMENDMENT NO. 1 – SCOPE OF SERVICES

TASK 5: FINAL DESIGN AND PLAN PREPARATION

- Removals (Section 40) (AMENDED TASK): Additional pavement and underground utility removal design, plan 5.03 preparation, and quantity calculations were required to extend the project area into the 2nd Avenue N and 11th St N intersection.
- 5.04 Storm and Sanitary Sewer Pipe and Structure Schedules (Section 50) (AMENDED TASK): Additional plan preparation for storm sewer pipe runs and structures were necessary to accommodate drainage around the added curb bulb-outs.
- Utility Plan and Profiles (Section 55) (AMENDED TASK): Additional storm sewer design, plan preparation, 5.05 and quantity calculations were required due to the addition of curb bulb-outs, which increased the complexity of the street drainage system. The original scope assumed 16 total storm sewer structures would be replaced in their existing locations. The existing drainage system needed to be redesigned and inlets needed to be relocated to accommodate the bulb-outs. The final design included 24 total storm sewer structures with 9 being replaced in their original location and 15 being installed in new locations. The inlets in new locations required profile/invert design that was not anticipated as part of the original scope.
 - Additional watermain design, plan preparation, and quantity calculation was required to extend watermain replacement through the intersection of 2^{nd} Ave N and 11^{th} St N.
- Paving Plan and Profile, Intersection Layouts, Sidewalk Layouts (Section 60) (AMENDED TASK): Additional 5.06 roadway design, plan preparation, and quantity calculations were required due to the addition of curb bulbouts, vertical curves, and the extension of the project limits into the intersection of 2nd Ave N and 11th St N to accommodate watermain replacement. These design features were not included in the original scope.
- Work Zone Traffic Control and Phasing Plan (Section 100) (AMENDED TASK): Additional temporary traffic 5.09 control design and plan preparation was required to accommodate additional work added at the intersection of 2nd Ave N and 11th St N.

- 5.12 Cross Sections (AMENDED TASK): Additional time was required to refine cross sections and prepare plan sheets to include the cross sections in the contract plan documents. This section was not intended to be included in the plans as part of the original scope of work.
- Plan Submittals (95% & Final) (AMENDED TASK): Additional time required to address comments received 5.14 after the 95% plan review meeting and after final plan submittal. This includes the time to re-prepare final plan sheets and plan sets.
- Final Quantities (AMENDED TASK): Additional time required to update final quantities based on comments 5.15 and changes received after the 95% plan review meeting and after final plan submittal.

Attachment #2
Apex Engineering Group, Inc.
Fee Estimate for Amendment No. 1
3rd Ave N - University Drive to 10th St N
12th St N - 3rd Ave N to 4th Ave N
1th St - 2nd Ave N to 4th Ave N
February 26, 2020

6		ž																		
\$23,638	182	\$0	0	\$0	0	\$ 1,488.00	16	\$7,080	09	£	0	\$8,100	09	\$4,930	34	\$2,040	12	0\$	•	Total Labor Hours / Costs
\$23,638	182	\$0	0	\$0	0	\$1,488	91	\$7,080	99	\$0	0	\$8,100	99	\$4,930	34	\$2,040	12	\$0	0	Task 5 Subtotal
\$1,492	12					\$372	*7	20.00				\$540	4	\$580	*					inal Quantities
\$2.884	22					\$372	*	\$472	**			\$540	17	\$1,160	80	\$340	23			lan Submittala (95% & Final)
\$2,228	18							\$1,888	16			.05		1000		\$340	ce			Cross Sections
\$662	9					\$372	¥					05		\$290	c)	-				lork Zone Traffic Control and Phasing Plan (Section 100)
\$6,735	52							\$3.776	32			\$540	4	\$1,740	12	\$680	ver			Paving Plan and Profile, Intersection Layouts, Sidewalk Layouts (Section 60)
\$8,154	09							5944	60			\$5,400	40	\$1,160	8	\$680	ч			ility Plan and Profiles (Section 55)
\$540	7					S						\$540	*							dorm and Sanitary Sewer Pipe and Structure Schedules (Section 50)
\$912	8					\$372	4					\$540	4							(Bection 40)
		NO.										1000				A CONTRACTOR OF THE PARTY OF TH				al Ceergn and Plan Preparation.
Labor Cost	HOURS	Cost	Hours	Cost	Hours	Cost	Hours	Cost	Hours	Cost	Hours	Cost	Hours	Cost	Hours	Cost	Hours	Cost	Hours	Task Description
1	1	00	\$87.00	\$138.00	\$13	\$93.00	\$9	\$118.00	511	00	\$109.00	9.00	\$135.00	\$145.00	\$14	\$170.00	517	00.0	\$180.00	Hourly Rate
Tobal	Total	Tech	Survey Tech	Sr. Survay Crow Chiof	Sr. Survey	Engineering Tech	Enginoe	Sr. Eng Tech	Sr. En	nginoor	Graduate Engineer	Design Engineer	Design	Design Engineer!!	Dasign	Senior Engineer	Senior	ipai	Principal	Classification

Total Estimate \$23,638

REPORT OF ACTION



PUBLIC WORKS PROJECTS EVALUATION COMMITTEE

Improvement District No.	
--------------------------	--

BR-20-C1

Type: Change Order #1

Location:

3 Ave N – Univ Dr to 10 St, 11 St – 2 Ave N

to 4 Ave N, 12 St - 3 Ave N to 4 Ave N

Date of Hearing:

5/11/2020

Date

Routing
City Commission

5/18/2020

PWPEC File Project File

X Scott Olson

The Committee reviewed the accompanying correspondence from Project Manager, Scott Olson, regarding Change Order #1 for changes to the phasing sequence. No monetary adjustments or time extensions to the contract.

Staff is recommending approval of Change Order #1.

On a motion by Bruce Grubb, seconded by Kent Costin, the Committee voted to recommend approval of Change Order #1.

RECOMMENDED MOTION

Concur with the recommendations of PWPEC and approve Change Order #1 for adjustments to the phasing sequence.

PROJECT FINANCING INFORMATION:

Recommended source of funding for project:	State, Utility, Sales Tax & Special Assessments	
	Yes	No

Developer meets City policy for payment of delinquent specials Agreement for payment of specials required of developer 50% escrow deposit required

100	140	
N/	Ά	
. N/	Ά	
N/	Ά	

Unanimous

17

COMMITTEE

Tim Mahoney, Mayor

Nicole Crutchfield, Director of Planning

Steve Dirksen, Fire Chief

Bruce Grubb, City Administrator

Ben Dow, Director of Operations

Steve Sprague, City Auditor

Brenda Derrig, City Engineer

Kent Costin, Finance Director

ATTEST:

Brenda E. Derrig, P.E.

Yes

17

7

7

7

17

1

17

14

No

厂

П

M

City Engineer

Present

17

7

7

7

17

17

1

]7

C:

Kristi Olson



Engineering Department

225 4th Street North Fargo, ND 58102 Phone: 701.241.1545 Fax: 701.241.8101 Email feng@FargoND.gov

www.FargoND.gov

Memorandum

To:

Members of PWPEC

From:

Scott Olson, Project Engineer

Date:

May 5, 2020

Re:

BR-20-C1 - Change Order # 1

Background:

Improvement District #BR-20-C1 is for replacement of the water main, sanitary sewer, street reconstruction and incidentals on 3rd Avenue North from University Drive to 10th Street, 11th Street North from 2nd Avenue North to 4th Avenue North, and 12th Street North from 3rd Avenue North to 4th Avenue North.

KPH is the prime contractor for Improvement District #BR-20-C1.

Adjustment to Phasing Sequence

The project is broken down into four separate phases. The original contract stated; "Phases 1 and 2 must be complete in sequential order and shall not overlap at any time. Phases 3 and 4 may be construction concurrently following the completion of phases 1 and 2. Individual phase durations and access maintenance requirements apply regardless of phase overlap".

KPH has requested an adjustment to the phasing sequence to be in the following order:

Phase 1

Phase 3

Phase 2

Phase 4

The request also calls for an overlap of phases 1 and 3, and that phase 2 will not begin until phases 1 and 3 are completed. This adjustment will allow KPH to have multiple crews on site for a longer period and thus completing work more efficiently and individual phase durations will remain the same. This will require no monetary adjustment nor a completion date adjustment to the contract.

KPH originally intended on beginning construction on April 13. Given the current COVID-19 pandemic Engineering had requested that the start date be May 4 or after to better align with the recommendation from state government and CDC guidelines. Engineering agrees with allowing this phase sequence adjustment in part because the time saved with the proposed sequencing essentially offsets the delay in start date.

Recommended Motion:

Approve the described Change Order #1.

Attachment

C:

Thomas Knakmuhs



ENGINEERING DEPARTMENT CHANGE ORDER REPORT CITY OF FARGO

KPH, Inc. Sanitary Sewer, Water Main, Storm Sewer, Street Reconstruction & Incidentals Change Order No For BR-20-C1 5/6/2020 Improvement District No **Project Name** Date Entered

This change is made under the terms of or is supplemental to your present contract, if and when approved, you are ordered to perform the work in accordance with the additions, changes, or alterations hereinafter described.

EXPLANATION OF CHANGE: Adjustment to Phasing Sequence

KPH has requested an adjustment to the phasing sequence to be in the following order:

Phase 1 Phase 3 Phase 2

Phase 4

The request also calls for an overlap of phases 1 and 3, and that phase 2 will not begin until phases 1 and 3 are completed. This adjustment will allow KPH to have multiple crews on site for a longer period and thus completing work more efficiently and individual phase duration's will remain the same. This will require no monetary adjustment nor a completion date adjustment to the contract.

KPH originally intended on beginning construction on April 13. Given the current COVID-19 pandemic Engineering had requested that the start date be May 4 or after to better align with the recommendation ffrom state government and CDC guidelines. Engineering agrees with allowing this phase sequence adjustment in part because the time saved with the proposed sequencing essentially offsets the delay in start date.

Section	Line No	Item Description	Unit	Orig Cont Qty	Prev C/O Qty	Prev Cont Qty	Curr C/O Qty	Tot Cont Qty	Unit Price (\$)	Prev Cont Qty Curr C/O Qty Tot Cont Qty Unit Price (\$) C/O Ext Price (\$)
Summary										
Source Of Funding	nding									
Net Amount (Net Amount Change Order # 1 (\$)	1 (\$)								
Previous Cha	Previous Change Orders (\$)									0.00
Original Cont	Original Contract Amount (\$)									2,492,014.65
Total Contrac	Total Contract Amount (\$)									2,492,014.65
										The second secon

I hereby accept this order both as to work to be performed and prices on which payment shall be based.

CONTRACT TIME

New Final Completion

Improvement District No: BR-20-C1

rMENT

CITY OF FARGO NGINEERING DEPARTI CHANGE ORDER REP(
--

0.00

10/23/2020

10/03/2020

Description **APPROVED** For Contractor

Title

APPROVED DATE

Department-Head

0.00

10/03/2020

10/23/2020

Attest

5-67-20

Page 2 of 2

Report Generated : 05/06/2020 01:38:58 PM

REPORT OF ACTION



PUBLIC WORKS PROJECTS EVALUATION COMMITTEE

Improvement District No.	BR-18-B1	Type: Change Orde	r #16		
Location: 10 St N – 4 Av	e N to 12 Ave N	Date of Hearing:	5/11/2020		
Routing City Commission PWPEC File Project File	<u>Date</u> 5/18/2020 X Rick Larson				
The Committee reviewed the accompanying correspondence from Project Manager, Rick Larson, regardless Order #16 submitted by NDDOT in the amount of \$13,996.56 to remove and replace bird in					

arding Change Order #16 submitted by NDDOT in the amount of \$13,996.56 to remove and replace bird netting installed as part of this project.

Staff is recommending approval of Change Order #16 in the amount of \$13,996.56 (City Portion \$1,399.66).

On a motion by Bruce Grubb, seconded by Kent Costin, the Committee voted to recommend approval of Change Order #16.

RECOMMENDED MOTION

C:

Kristi Olson

Concur with the recommendations of PWPEC and approve Change Order #16 in the amount of \$13,996.56 (City Portion \$1,399.66) to NDDOT.

PROJECT FINANCING INFORMATION: Recommended source of funding for project: Fed, Sta	ate, Utility & Spec	cial Assess	ments_	
Developer meets City policy for payment of delinquent spe Agreement for payment of specials required of developer 50% escrow deposit required	cials			Yes No N/A N/A N/A
COMMITTEE	Present	Yes	No	Unanimous
Tim Mahoney, Mayor Nicole Crutchfield, Director of Planning Steve Dirksen, Fire Chief Bruce Grubb, City Administrator Ben Dow, Director of Operations Steve Sprague, City Auditor Brenda Derrig, City Engineer Kent Costin, Finance Director	[구] [구] [구] [구] [구] [구]	다 다 다 다 다 다 다 다		
ATTEST:	B	le E	V.	<u> </u>

Brenda E. Derrig, P.E.

City Engineer



Engineering Department

225 4th Street North Fargo, ND 58102

Phone: 701.241.1545 | Fax: 701.241.8101 Email feng@FargoND.gov

www.FargoND.gov

Memorandum

To: Members of PWPEC

From: Rick Larson, Project Manager

Date: May 6, 2020

Re: Improvement District No. BR-18-B1 – Change Order #16

Background:

Improvement District No. BR-18-B1 is a cost participating project between the North Dakota Department of Transportation and the City of Fargo for the reconstruction of 10th Street North from 4th Avenue to 12th Avenue. Portions of this project including the Water Main, Sanitary Sewer, and Storm Lift Station are 100% City Funds.

Master Construction is the Prime Contractor.

Change Order #16

Remove and replace bird netting installed as part of this project. Due to snow load collecting from gaps in the bridge deck above during the first winter and construction equipment damage the following spring, this netting sustained irreversible damage and required replacement. Along with new netting, additional support cables and access zippers were also installed. BNSF Rail Road filled holes in the deck of the bridge to prevent future snow from collecting in the new netting. The total replacement cost is \$13,996.56.

The total cost of Change Order #16 is \$13,996.56, which is a participating project cost. The City's share of these participating items is 10% or \$1,399.66.

Recommended Motion:

Approve Change Order #16 in the amount of \$13,996.56 (City Portion: \$1,399.66) for Improvement District No. BR-18-B1.

RJL/klb Attachment

C: Thomas Knakmuhs

Cost Breakdown

Original replacement cost as per bid item - \$25,640 Price bid by Key to replace, no mark-up - \$14,598.94 Additional cables and zippers - \$6,697.14

50% replacement cost, no mark-up - \$7,299.47

Additional cables and zippers, no mark-up - \$6,697.14

Total change order value - \$13,996.61

(105.08+ 112.42) / 2 X 32' wide = 3480 SF

\$13,996.61 / 3480 = \$4.022 / SF

Since these prices come in under what the bid price was for the work per plans, this price is acceptable.

North Dakota Department of Transportation **Change Order**

Page 1 of 1

Change Order No: 16

Project: UGP-NHU-CPU-8-081(038)927

PCN: 21168

SubProject: 4 STRUCTURE REPAIR

County: Cass

For: GRADING, SALVAGED BASE, CONCRETE PAVING, STORM WATER

Contractor: MASTER CONSTRUCTION CO INC

PO BOX 788

FARGO, ND 58107-0788

Original Contract Amount:

\$7,103,169.83

Date Created: 09/04/2018

Date Approved:

Spec Code No No Item of Work INCREASE TO BID ITEM		Unit	Original Quantity	+ or - Quantity	Unit Price	Increase Amount	Decrease Amount
PARTICIPATING (NHU FUNDS) 930 7000 NETTING		SF	720.00	3,480.00	4.022*	13,996.56	
Net Increase or Decrease to Date	60,229.74	Part	33,305.71	NON-PART		13,996.56	
				PARTI	CIPATING	13,996.56	

Due to This Change, the Contract Time: NO CHANGE.

Classification

Administrative Change

EXPLANATION OF CHANGE IN PLAN RECOMMENDED

If the federal funds authorized in the cost participation agreement with the local agency is exceeded and federal funds are not available for this change, the local agency will assume the total cost of this change order.

The bird netting was partially damaged through the winter due to snow load coming through the deck of the railroad bridge. A lot more damage was done to the netting as construction progressed. Due to the additional damage, Master Construction will pay 50% of the cost of replacement. All new support cables and netting were installed. Additional cables, anchors and zippers are covered by the project.

lyh Al	4/28/20		
CONTRACTOR	DATE	() Approval Recommended PROJECT ENGINEER	() Approved DATE
CITY/COUNTY/OTHER OFFICIAL	DATE	() Approval Recommended DISTRICT ENGINEER	() Approved DATE
REPRESENTING	DATE	() Approval Recommended OFFICE OF OPERATIONS	() Approved DATE





Engineering Department

225 4th Street North Fargo, ND 58102

Phone: 701.241.1545 | Fax: 701.241.8101 Email feng@FargoND.gov

www.FargoND.gov

Board of City Commissioners City of Fargo 200 North Third Street Fargo, ND 58102

Re: Memorandum of Offer to Landowner

Temporary Easement

Improvement District #BN-20-C1

Dear Commissioners:

Enclosed and delivered to the City Commission office is an original Memorandum of Offer to Landowner document for the acquisition of a temporary easement in association with Improvement District #BN-20-C1. Final purchase price has been reached and at this time we are requesting authorization from the Commission to proceed with the purchase. All land acquisition procedures have been followed and the City Engineer's office recommends purchase.

<u>RECOMMENDED MOTION</u>: I/we hereby move to approve and authorize purchase of a temporary easement from **Adam & Julie Hollingsworth** in association with Improvement District #BN-20-C1 and that the Mayor is instructed to execute the Memorandum of Offer to Landowner on behalf of the City of Fargo.

Please return a copy of the signed originals.

Respectfully submitted,

Shawn G. Bullinger

Land Acquisition Specialist

C: Nancy J. Morris

MEMORANDUM OF OFFER TO LANDOWNER

Page Gity of Fargo, Engineering Department

P-0-0-1-0-1	County		Parcel(s)	
Project BN-20-C1	Cass		01-8421-00070-000	
Landowner Adam & Julie Hollingswor	rth			
Mailing Address 2704 64th Ave S Farg				
The following-described real pro		d tempora	ry easement areas are b	eing acquired
for project purposes:	porty and or related			
See attached exhibit(s).				
I, as right of way agent for the offer the following amount of \$ _ temporary taking of the foresaid phas been established through of City of Fargo Minimum Payment	305.00 parcels and all dama one of the following	ages incide , Basic D	as full compensation fo ental thereto. The offer se ata Book, Certified Appra	r the fee and/or t forth
Improvemen Damages to	Total O	/* \$_ \$_ ffer	305.00 \$	305.00
*Description of Damages to Rem	ainder are as follow	s:		
Owner Signature Signature hereby constitutes acceptance of offer a	as presented above.	Shawn G. Land Acquisi	Bullinger tion Specialist, City of Fargo	
Owner Signature Signature hereby constitutes acceptance of offer a	as presented above.	Fargo City approves t	Commision has considered the the same:	offer and
Fargo)	Timo MAYOR	thy J. Mahoney	*
(1)				

DATE

<u>EASEMENT</u> (Temporary Construction Easement)

KNOW ALL MEN BY THESE PRESENTS that ADAM AND JULIE HOLLINGSWORTH, hereinafter referred to as "Grantor", for and in consideration of the sum of One Dollar and other valuable consideration (\$1.00), to it in hand paid the receipt whereof is hereby acknowledged, HEREBY GRANTS UNTO THE CITY OF FARGO, CASS COUNTY, NORTH DAKOTA, a municipal corporation, its successors and assigns, hereinafter referred to as "Grantee", a temporary construction easement over, upon and in land hereinafter described for the purpose of flood protection measures construction and activities appurtenant thereto, said land being more fully described, to-wit:

A 10-foot wide temporary construction easement located in the East Half of Lot 7 and Lot 8, SOUTH HAVEN SUBDIVISION, located in Section 11, Township 138 North, Range 49 West of the Fifth Principal Meridian, County of Cass, State of North Dakota, described as follows:

The North 10 feet is as measured perpendicular to the north line of said East Half of Lot 7 and Lot 8.

Said easement area is shown as the shaded area on "Exhibit A", attached hereto, and contains 1,500 square feet, more or less, and is subject to any easements or rights of way previously recorded.

Grantor, its successors and assigns, hereby covenants to and with Grantee that Grantee's officers, contractors, agents and employees may at any and all times, when necessary or convenient to do so, go over and upon said above-described parcel of land and perform any and all acts necessary or convenient to carry into effect the purpose for which the grant is made.

Grantor, its successors and assigns, further agrees that they will not disturb, injure, molest or in any manner interfere with said parcel to be used for the storage of dirt and all other construction

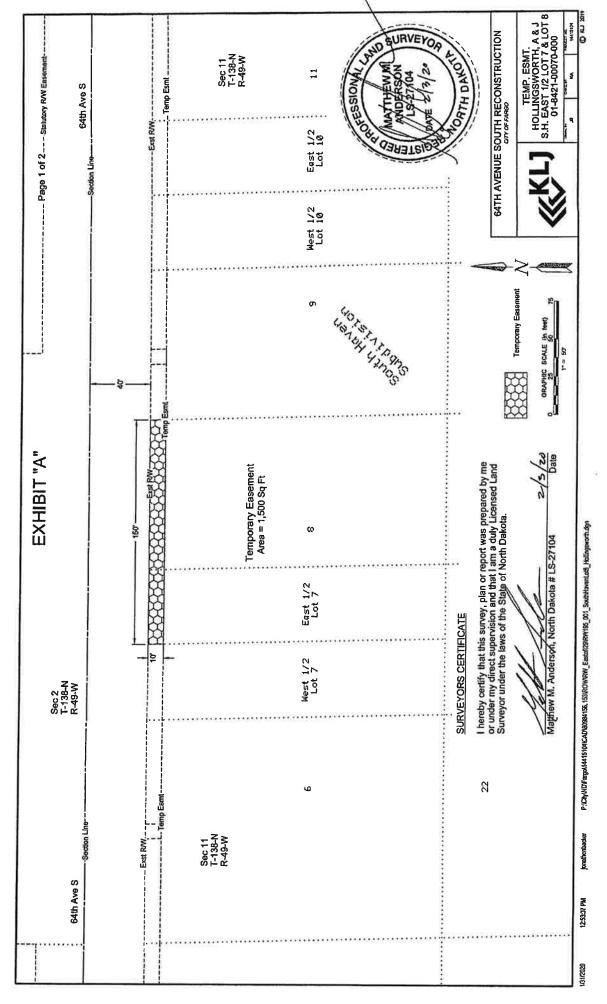
activities during the construction phase of said project and Grantor expressly warrants and states that no buildings, trees, shrubs or other obstacles of any kind shall be placed or located upon the parcel so as to interfere in any manner with the said parcel to be used for the storage of dirt and all other construction activities during the construction phase of said project. Grantee, at its own expense, shall refill any excavation it makes and level the ground thereafter, leaving the premises in as good condition as it was prior to the time of storage of dirt and all other construction activities was begun.

This easement shall terminate on December 1, 2020.

(Signatures on following page.)

IN WITNESS WHEREOF, Grantor set its	s hand and caused this instrument to be executed
this 29 day of Affice, 2020.	
	GRANTORS:
	ll.
	Adam Hollingsworth Julie Hollingsworth
STATE OF NORTH DAKUTA) ss. COUNTY OF LASS)	
A	
SHAWN G. BULLINGER Notary Public State of North Dakota My Commission Expires May 18, 2021	Notary Public Cass County, North Dakota
TOTAL TENT NEW TOTAL TOTAL TO THE STATE OF T	

9	GRANTEE:
	City of Fargo, a North Dakota municipal corporation
	Timothy J. Mahoney, M.D., Mayor
ATTEST	
Steve Sprague, City Auditor	
STATE OF NORTH DAKOTA)	
COUNTY OF CASS) ss.	
state, personally appeared TIMOTHY J. N known to be the Mayor and City Auditor, re	, before me, a notary public in and for said county and MAHONEY, M.D. and STEVEN SPRAGUE, to me espectively, of the City of Fargo, Cass County, North led in and that executed the within and foregoing in municipal corporation executed the same.
e @	• •
	Notary Public
(SEAL)	Cass County, ND My Commission expires:
The legal description was prepared by: Matthew M. Anderson, ND LS-27104, KLJ 32 nd Avenue South, Suite 201 Fargo, ND 58103	This document was prepared by: Nancy J. Morris Assistant City Attorney Erik R. Johnson & Associates, Ltd. 505 Broadway N., Ste. 206 Fargo, ND 58102 (701) 280-1901 nmorris@lawfargo.com



E1/2 of Lot 7 & Lot 8, SOUTH HAVEN SUBDIVISION

Temporary Construction Easement.
A 10-foot wide temporary construction easement located in the East Half of Lot 7 and Lot 8, SOUTH HAVEN SUBDIVISION, located in Section 11, Township 138 North, Range 49 West of the Fifth Principal Meridian, County of Cass, State of North Dakota, described as follows:

The North 10 feet is as measured perpendicular to the north line of said East Half of Lot 7 and Lot 8.

Sald easement area is shown as the shaded area on "Exhibit A" and contains 1,500 square feet, more or less, and is subject to any easements or rights of way previously recorded.

The legal description was prepared by Matthew M. Anderson, ND LS-27104, KLJ 3203 32* Avenue South, Suite 201, Fargo, ND 58103.

MATTHEWM, PO LS-2710* MONTH DAKOTA

I hereby certify that this survey, plan or report was prepared by me or under my direct supervision and that I am a duly Licensed Land Surveyor under the laws of the State of North Dakota.

SURVEYORS CERTIFICATE

Matthew M. Anderson, North Dakota # LS-27104

Sale Date

64TH AVENUE SOUTH RECONSTRUCTION

TEMP. ESMT.
HOLLINGSWORTH, A & J
S.H. EAST 1/2 LOT 7 & LOT 8
01-8421-00070-000

WHSTON O RJ. 2019

ş

jonathorbacker 12:53:37 PM





Engineering Department

225 4th Street North Fargo, ND 58102

Phone: 701.241.1545 | Fax: 701.241.8101 Email feng@FargoND.gov

www.FargoND.gov

May 13, 2020

Honorable Board of City Commissioners City of Fargo Fargo, ND

Re:

Improvement District No. AN-19-J1

Dear Commissioners:

Bids were opened at 11:30 AM on Wednesday, May 13, 2020, for PC Concrete Alley Paving & Incidentals, Improvement District No. AN-19-J1, located at 11th Avenue to 12th Avenue North between 3rd Street and 4th Street North.

The bids were as follows:

Dirt Dynamics	\$153,362.00
Opp Construction	\$183,070.00
MAK Construction	\$188,880.00

Engineer's Estimate

\$150,134.00

The special assessment escrow is not required.

This office recommends award of the contract to Dirt Dynamics in the amount of \$153,362.00 as the lowest and best bid. No protests have been received.

Sincerely,

Thomas Knakmuhs

Assistant City Engineer

TAK/jmg

IMPROVEMENT DISTRICT # AN-19-J1

PC Concrete Alley Paving & Incidentals

11th ave to 12th ave n between 3rd st and 4th st n.

WHEREAS, bids have been opened and filed for the above described Improvement District for City of Fargo, North Dakota; and WHEREAS, an estimate of the cost of work is required by the engineer for the City of Fargo, North Dakota;

NOW THEREFORE Tom Knakmuhs, do hereby certify as follows:

That I am the Assistant City Engineer for the City of Fargo, North Dakota;

That the following is detailed statement of the estimated cost of the job described as:

PC Concrete Alley Paving & Incidentals Improvement District # AN-19-J1 of the City of Fargo, North Dakota.

Line Description	Unit	Quantity	Unit Price (\$)	Amount (\$)
Storm Sewer		•	,,,	
1 Remove Pipe All Sizes All Types	LF	20.00	20.00	400.00
2 F&I Inlet - Round (RDI) Reinf Conc	EA	2.00	2,800.00	5,600.00
3 F&I Pipe w/GB SDR 35 - 10" Dia PVC	LF	344.00	60.00	20,640.00
4 Connect Pipe to Exist Structure	EA	1.00	1,400.00	1,400.00
0			orm Sewer Total	28,040.00
Paving				
	richara alam			
5 Excavation	CY	580,00	18.00	10,440.00
6 Subgrade Preparation	SY	1,488.00	4.00	5,952.00
7 Remove Driveway All Thicknesses All Types	SY	92.00	12.00	1,104.00
8 Rem & Repl Curb & Gutter	LF	30.00	105.00	3,150.00
9 F&I Pavement 6" Thick Reinf Conc	SY	1,400.00	64.00	89,600.00
10 F&I Driveway 6" Thick Reinf Conc	SY	88.00	72.00	6,336.00
11 Casting to Grade - w/Conc	EA	2.00	950.00	1,900.00
12 Mulching Type 1 - Hydro	SY	200.00	8.00	1,600.00
13 Seeding Type B	SY	200.00	8.00	1,600,00
14 Inlet Protection - Existing Inlet	EA	4.00	165.00	660.00
15 Inlet Protection - New Inlet	EA	2.00	215.00	430.00
16 Traffic Control - Type 1	LS	1.00	900,00	900.00
17 F&I Rock Mulch	TON	10.00	165.00	1,650,00
			Paving Total	125,322.00
		Total Co	nstruction in \$	153,362.00
	I	Engineering	10.00 %	15,336.20
	L	egal & Misc	3.00 %	4,600.86
	Co	ntingencies	10.00 %	15,336.20
	Ad	ministration	4.00 %	6,134.48
		Interest	4.00 %	6,134.48
		Total Es	timated Costs	200,904.22
		Spec	cial Assessments	200,904,22
		Ur	funded Costs	0.00

IN WITNESS THEREOF, I have hereunto set my hand and seal

11

Date: 05/14/2020

Assistant City Engineer

Tom Knakmuhs





Phone: 701.241.1545 | Fax: 701.241.8101 Email feng@FargoND.gov www.FargoND.gov

Engineering Department 225 4th Street North Fargo, ND 58102

May 13, 2020

Honorable Board of City Commissioners City of Fargo Fargo, ND

Re:

Improvement District No. BN-20-E1

Dear Commissioners:

Bids were opened at 2:30 PM on Wednesday, May 13, 2020, for Sanitary Sewer, Water Main, Storm Sewer, Paving, Site Grading, Lighting & Incidentals, Improvement District No. BN-20-E1, located at Madelyn's Meadow 2nd Addition.

The bids were as follows:

Fox Underground, Inc.		\$2,276,863.90
Northern Improvement Co.		\$2,304,158.95
Border States Paving, Inc.		\$2,507,839.39
Sellin Brothers, Inc.		\$2,779,122.75
Dakota Underground Co.	8	\$2,849,568.00

Engineer's Estimate

\$2,433,758.00

The special assessment escrow is not required.

This office recommends award of the contract to Fox Underground, Inc. in the amount of \$2,276,863.90 as the lowest and best bid. No protests have been received.

Sincerely,

Thomas Knakmuhs **Assistant City Engineer**

TAK/klb

IMPROVEMENT DISTRICT # BN-20-E1

Sanitary Sewer, Water Main, Storm Sewer, Paving, Site Grading, Lighting & Incidentals

Madelyn's Meadows 2nd Addition

WHEREAS, bids have been opened and filed for the above described Improvement District for City of Fargo, North Dakota; and WHEREAS, an estimate of the cost of work is required by the engineer for the City of Fargo, North Dakota;

NOW THEREFORE Tom Knakmuhs, do hereby certify as follows:

That I am the Assistant City Engineer for the City of Fargo, North Dakota;

That the following is detailed statement of the estimated cost of the job described as:

Sanitary Sewer, Water Main, Storm Sewer, Paving, Site Grading, Lighting & Incidentals Improvement District # BN-20-E1 of the City of Fargo, North Dakota.

Line Description	Unit	Quantity	Unit Price (\$)	Amount (\$)
Miscellaneous				
1 Topsoil - Strip & Spread	LS	1.00	40,000.00	40,000.00
2 Site Grading	LS	1.00	14,000.00	14,000.00
3 Seeding Type C	SY	6,500.00	0.30	1,950.00
4 Mulching Type 2 - Straw	SY	6,500.00	0.25	1,625.00
5 Sediment Control Log 10" to 15" Dia	LF	950.00	3.25	3,087.50
6 Inlet Protection - Existing Inlet	EA	10.00	200.00	2,000.00
7 Inlet Protection - New Inlet	EA	29.00	225.00	6,525.00
8 Stormwater Management	LS	1.00	1,200.00	1,200.00
		Mis	cellaneous Total	70,387.50
Sanitary Sewer				
9 F&I Manhole 4' Dia Reinf Conc	EA	11.00	4,500.00	49,500.00
10 F&I Manhole w/Ext Drop 4' Dia Reinf Conc	EA	3.00	12,000.00	36,000.00
11 Connect Pipe to Exist Pipe	EA	2.00	450.00	900.00
12 F&I Pipe SDR 26 - 6" Dia PVC	LF	3,740.00	26.00	97,240.00
13:F&I Pipe w/GB SDR 26 - 6" Dia PVC	LF	40.00	71.00	2,840.00
14 F&I Pipe SDR 26 - 8" Dia PVC	LF	2,470.00	28.00	69,160.00
15 F&I Pipe SDR 35 - 10" Dia PVC	LF	670.00	35.00	23,450.00
16 F&I Pipe SDR 35 - 12" Dia PVC	LF	790.00	47.00	37,130.00
17 Connect Sewer Service	EA	75.00	250.00	18,750.00
18 F&I Saddle Wye 8"x6" PVC	EA	2.00	250.00	500.00
		Sani	tary Sewer Total	335,470.00
Cass Rural Water Improvements		1146		
19 F&I Fittings C153 Ductile Iron	LB	3,131.00	4.50	14,089.50
20 F&I Hydrant	EA	6.00	4,300.00	25,800.00
21 F&I Insulation 4" Thick	SY	28.00	36.00	1,008.00
22 F&I Pipe C900 DR 18 - 6" Dia PVC	LF	52.00	24.00	1,248.00
23 F&I Pipe C900 DR 18 - 8" Dia PVC	LF	4,285.00	26.00	111,410.00
24 F&I Pipe C900 DR 18 - 12" Dia PVC	LF	75.00	44.00	3,300.00
25 F&I Gate Valve 6" Dia	EA	6.00	1,250.00	7,500.00
26 F&I Gate Valve 8" Dia	EA	12.00	1,650.00	19,800.00
27 F&I Pipe 1" Dia Water Service	ĹF	3,250.00	12.50	40,625.00
28 F&I Pipe w/GB 1" Dia Water Service	LF	14.00	42.00	588.00
29 F&I CS & Box 1" Dia	EA	77.00	390.00	30,030.00
30 Connect Water Service	EA	77.00	300.00	23,100.00
	Cass	Rural Water Imp	rovements Total	278,498.50
Storm Sewer				
31 Modify Manhole	EA	14.00	2,000.00	28,000.00
32 F&I Manhole 4' Dia Reinf Conc	EA	7.00	2,200.00	15,400.00
33, F&I Manhole 5' Dia Reinf Conc	EA	2.00	5,000.00	10,000.00

IMPROVEMENT DISTRICT # BN-20-E1

Sanitary Sewer, Water Main, Storm Sewer, Paving, Site Grading, Lighting & Incidentals

		Lighting & incidental	_		
34	F&I Manhole 6' Dia Reinf Conc	EA	3.00	5,600.00	16,800.00
35	F&I Manhole 7' Dia Reinf Conc	EA	1.00	8,900.00	8,900.00
36	F&I Inlet - Single Box (SBI) Reinf Conc	EA	16.00	2,000.00	32,000.00
37	F&I Inlet - Round (RDI) Reinf Conc	EA	7.00	1,300.00	9,100.00
38	Connect Pipe to Exist Structure	EA	10.00	550.00	5,500.00
39	F&I Pipe 12" Dia	LF	665.00	23.00	15,295.00
40	F&I Pipe 15" Dia	LF	1,140.00	28.00	31,920.00
41	F&I Pipe 18" Dia	LF	95.00	40.00	3,800.00
42	F&I Pipe 24" Dia	LF	75.00	56.00	4,200.00
43	F&I Pipe 30" Dia	LF	45.00	94.00	4,230.00
44	F&I Pipe 12" Dia Reinf Conc	LF	68.00	36.00	2,448.00
45	F&I Pipe w/GB 15" Dia Reinf Conc	LF	250.00	72.00	18,000.00
46	F&I Flared End Section 12" Dia Reinf Conc	EA	1.00	800.00	800.00
47	F&I Flared End Section 15" Dia Reinf Conc	EA	2.00	950.00	1,900.00
48	F&I Splash Pad 7" Thick Reinf Conc	SY	5.00	225.00	1,125.00
49	Rem & Repl Casting - Self Leveling	EA	2.00	1,500.00	3,000.00
			Stor	m Sewer Total	212,418.00
Paving					
50	Fill - Contractor Supply	CY	8,000.00	11.00	88,000.00
	Excavation	CY	2,725.00	4.00	10,900.00
	Subcut	CY	5,350.00	4.00	21,400.00
	Subgrade Preparation	SY	16,050.00	2.00	32,100.00
	F&I Woven Geotextile	SY	16,050.00	2.50	40,125.00
	F&I Class 5 Agg - 8" Thick	SY	16,050.00	9.00	144,450.00
	F&I Edge Drain 4" Dia PVC	LF	8,040.00	7.00	56,280.00
	F&I Curb & Gutter Mountable (Type I)	LF	8,040.00	16.00	128,640.00
	Rem & Repl Curb & Gutter	LF	130.00	80.00	10,400.00
	F&I Sidewalk 4" Thick Reinf Conc	SY	980.00	45.00	44,100.00
	F&I Sidewalk 6" Thick Reinf Conc	SY	290.00	46.00	13,340.00
	Remove Sidewalk All Thicknesses All Types	SY	32.00	10.00	320.00
	F&I Shared Use Path 5" Thick Reinf Conc	SY	2,940.00	46.00	135,240.00
	F&I Det Warn Panels Cast Iron	SF	520.00	52.00	27,040.00
	F&I Aggregate for Asph Pavement FAA 43	TON	4,550.00	39.50	179,725.00
the same become a figure	F&I Asphalt Cement PG 58H-34	TON	255.00	500.00	127,500.00
all and the same below	Casting to Grade - Blvd	EA	15.00	435.00	6,525.00
the second section of the	Casting to Grade - no Conc	EA	32.00	435.00	13,920.00
	GV Box to Grade - Blvd	EA	9.00	280.00	2,520.00
60 - Peter 19	GV Box to Grade - no Conc	EA	10.00	2 80.0 0	2,800.00
*****	Remove Pavement 8" Thick Asph	SY	135.00	12.00	1,620.00
	Mulching Type 1 - Hydro	SY	15,300.00	0.45	6,885.00
	Seeding Type C	SY	15,300.00	0.30	4,590.00
				Paving Total	1,098,420.00
Levee			Marine Charles		PERSON
73	Topsoil - Strip & Spread	LS	1.00	20,000.00	20,000.00
	F&I Pipe 15" Dia	LF		The state of the s	
- into	F&I Pipe 24" Dia	LF	120.00 60.00	28.00	3,360.00
	F&I Canal Gate 15" Dia Aluminum	EA	2.00	56.00 4,500.00	3,360.00 9,000.00
	F&I Canal Gate 13' Dia Aluminum	EA	1.00	5,500.00	
	Embankment	CY	12,820.00	5,500.00	5,500.00 64,100.00
1110	Mulching Type 2 - Straw	SY	18,000.00	0.20	3,600.00
	Seeding Type C	SY	18,000.00	0.30	5,400.00
	Sediment Control Log 10" to 15" Dia	LF	60.00	3.25	195.00
	zoumon John Clay to to 10 10 Did	a ED	00.00		

IMPROVEMENT DISTRICT # BN-20-E1

Sanitary Sewer, Water Main, Storm Sewer, Paving, Site Grading, Lighting & Incidentals


Signing			労養・養養	
82 F&I Diamond Grade Cubed	SF	77.80	25.00	1,945.00
83 F&I High Intensity Prismatic	SF	29.30	20.00	586.00
84 F&I Sign Assembly	EA	4.00	65.00	260.00
85 F&l Sign Assembly & Anchor	EA	17.00	75.00	1,275.00
86 F&I Barricade Type III	EA	2.00	525.00	1,050.00
87 Relocate Sign Assembly	EA	2.00	225.00	450.00
			Signing Total	5,566.00
Street Lighting				
88 F&I Base 5' Deep Reinf Conc	EA	26.00	510.00	13,260.00
89 F&I Conductor #6 USE Cu	LF	15,792.00	1.45	22,898.40
90 F&l Innerduct 1.5" Dia	LF	5,297.00	6.50	34,430.50
91 F&I Luminaire Type A	EA	26.00	1,650.00	42,900.00
92 F&I Light Standard Type A	EA	26.00	1,850.00	48,100.00
The state of the s	The state of the s	Street l	ighting Total	161,588.90
		Total Cons	truction in \$	2,276,863.90
	Engin	eering	10.00 %	227,686.39
	Legal &	& Misc	3.00 %	68,305.92
	Continge	encies	10.00 %	227,686.39
	Adminis	tration	4.00 %	91,074.56
	Îr	iterest	4.00 %	91,074.56
		Total Estir	nated Costs	2,982,691.71
		Special Assessments		2,617,858.67
		Cass Rural WUD Funds		364,833.04
	1	Unfu	Inded Costs	0.00

IN WITNESS THEREOF, I have hereunto set my hand and seal

Date: 05/13/2020

Tom Knakmuhs

Assistant City Engineer







Engineering Department

225 4th Street North Fargo, ND 58102

Phone: 701.241.1545 | Fax: 701.241.8101 Email feng@FargoND.gov www.FargoND.gov

May 13, 2020

Honorable Board of City Commissioners City of Fargo Fargo, ND

Re:

Improvement District No. BN-20-F1

Dear Commissioners:

Bids were opened at 11:30 AM on Wednesday, May 13, 2020, for Sanitary Sewer, Water Main, Storm Sewer, Paving, Site Grading, Street Lights & Incidentals, Improvement District No. BN-20-F1, located at Legacy I – 6th Addition.

The bids were as follows:

Fox Underground, Inc.	\$2,091,266.50
Northern Improvement Company	\$2,239,790.10
Dakota Underground Company	\$2,660,545.80

Engineer's Estimate

\$1,993,692.70

The special assessment escrow is not required.

This office recommends award of the contract to Fox Underground, Inc. in the amount of \$2,091,266.50 as the lowest and best bid. No protests have been received.

Sincerely,

Thomas Knakmuhs

Assistant City Engineer

TAK/jmg

IMPROVEMENT DISTRICT # BN-20-F1

Sanitary Sewer, Water Main, Storm Sewer, Paving, Site Grading, Street Lights & Incidentals

Legacy I - 6th Addition

WHEREAS, bids have been opened and filed for the above described Improvement District for City of Fargo, North Dakota; and WHEREAS, an estimate of the cost of work is required by the engineer for the City of Fargo, North Dakota;

NOW THEREFORE Tom Knakmuhs, do hereby certify as follows:

That I am the Assistant City Engineer for the City of Fargo, North Dakota;

That the following is detailed statement of the estimated cost of the job described as:

Sanitary Sewer, Water Main, Storm Sewer, Paving, Site Grading, Street Lights & Incidentals Improvement District # BN-20-F1 of the City of Fargo, North Dakota.

the City of Fargo, North Dakota.					
Line Description		Unit	Quantity	Unit Price (\$)	Amount (\$)
Sanitary Sewer					
1 F&I 1-1/4" Trench Found Rock 4" thru 12" Dia		LF	944.00	2,00	1,888.00
2 F&I Manhole 4' Dia Reinf Conc		EA	2.00	4,100.00	8,200.00
3 F&I Manhole w/Ext Drop 4' Dia Reinf Conc		EA	1_00	12,000.00	12,000.00
4 Connect Pipe to Exist Pipe		EA	3.00	650.00	1,950.00
5 F&I Pipe SDR 26 - 6" Dia PVC		LF	1,584.00	26.00	41,184.00
6 F&I Pipe SDR 26 - 8" Dia PVC		LF	283,00	28.00	7,924.00
7 F&I Pipe SDR 26 - 12" Dia PVC		LF	145.00	55.00	7,975.00
8 F&I Pipe SDR 35 - 10" Dia PVC		LF	516.00	35.00	18,060.00
9 Connect Sewer Service		EΑ	29.00	250,00	7,250.00
10 Adjust Manhole		EA	4,00	700,00	2,800.00
			Sani	tary Sewer Total	109,231.00
Water Main					
11 F&I Fittings C153 Ductile Iron		LB	1,512.00	4.25	6,426.00
12 F&I Hydrant		EA	3.00	4,300.00	12,900.00
13 Relocate Hydrant		EA	1.00	1,200.00	1,200.00
14 Connect Pipe to Exist Pipe		EA	6.00	1,450.00	8,700.00
15 F&I Pipe C900 DR 18 - 6" Dia PVC		LF	27.00	24.00	648.00
16 F&I Pipe C900 DR 18 - 8" Dia PVC		LF	343.00	26.00	8,918.00
17 F&I Pipe C900 DR 18 - 12" Dia PVC		LF	1,574.00	44.00	69,256.00
18 Remove Pipe All Sizes All Types	11 71 11	LF	20.00	11.00	220.00
19 F&I Gate Valve 6" Dia		EA	3.00	1,250.00	3,750.00
20 F&I Gate Valve 8" Dia		EA	2.00	1,650.00	3,300.00
21 F&I Gate Valve 12" Dia		EA	4.00	3,100.00	12,400.00
22 F&I Pipe 1" Dia Water Service		LF	1,284.00	13.00	16,692.00
23 Connect Water Service		EA	26.00	300.00	7,800.00
24 F&I CS & Box 1" Dia		EA	26.00	390.00	10,140.00
			\	Nater Main Total	162,350.00
Storm Sewer					
25 F&I Saddle Manhole Reinf Conc		EA	1.00	4,600.00	4,600.00
26 Modify Manhole		EA	6.00	600.00	3,600.00
27 F&I Manhole 5' Dia Reinf Conc		EA	3.00	3,700.00	11,100.00
28 F&I Manhole 4' Dia Reinf Conc		EA	4.00	2,300.00	9,200.00
29 F&I Manhole 6' Dia Reinf Conc		EA	1.00	6,700.00	6,700.00
30 F&I Inlet - Single Box (SBI) Reinf Conc		EA	15.00	1,900.00	28,500.00
31 F&I Inlet - Round (RDI) Reinf Conc		EA	10.00	1,300.00	13,000.00
32 Plug Pipe 14" thru 24" Dia		EA	2.00	280.00	560.00
33 Plug Pipe 27" thru 36" Dia		EA	1.00	280.00	280.00
34 Connect Pipe to Exist Pipe		EA	1.00	375.00	375.00

IMPROVEMENT DISTRICT # BN-20-F1

Sanitary Sewer, Water Main, Storm Sewer, Paving, Site Grading, Street Lights & Incidentals

.	5.00	550.00	0.750.55
			2,750.00
			3,248,00
			3,960.00
			10,101.00
			6,270.00
			12,880.00
			14,688.00
			12,485.00
			1,752.00
			16,800.00
			192.50
			1,600.00
		52.00	10,556.00
	24.00	60.00	1,440.00
	54.00	84.00	4,536.00
LF	51.00	94.00	4,794.00
SY	67.00	75,00	5,025.00
		rm Sewer Total	190,992.50
SY	10.00	10.00	100.00
LŞ	1.00	44,000.00	44,000.00
LS	1.00	14,000.00	14,000.00
CY	4,100.00	11.00	45,100.00
CY	1,300.00	4,00	5,200.00
CY	1,300,00	4.00	5,200.00
SY	11,512.00	1,50	17,268.00
SY	11,512.00	2,50	28,780.00
SY	11,512.00	9.00	103,608.00
LF			34,349.00
LF 🌯			32,562.00
LF			58,862.00
LF			100.00
SY			34,980.00
SY			4,752.00
			103,995.00
			4,100.00
			18,460.00
			146,150.00
			111,000.00
			6,400.00
			3,480.00
			1,305.00
			560.00
			840.00
			14,539,50
			9,693.00
٥.	02,010.00		849,383.50
			0.0,000.00
EA	1.00	350.00	350.00
LA	1.00		
EA	1.00	800.00	800.00
			800.00 650.00
	SY LS LS CY CY SY SY LF LF LF LF SY SY SF TON TON EA EA EA EA SY SY	LF 116.00 LF 99.00 LF 273.00 LF 114.00 LF 322.00 LF 306.00 LF 227.00 LF 24.00 LF 700.00 LF 700.00 LF 17.50 LF 32.00 LF 54.00 LF 54.00 LF 51.00 SY 67.00 Sto SY 10.00 CY 4,100.00 CY 1,300.00 CY 1,300.00 CY 1,300.00 CY 1,512.00 SY 11,512.00 SY 11,512.00 SY 11,512.00 LF 4,907.00 LF 4,907.00 LF 1,809.00 LF 1,809.00 LF 3,098.00 LF 10.00 SY 636.00 SY 99.00 SY 2,311.00 SY 82.00 SF 355.00 TON 3,700.00 TON 222.00 EA 4,00 EA 8.00 EA 2.00 EA 3.00 SY 32,310.00 SY 32,310.00 SY 32,310.00	LF 116,00 28,00 LF 99,00 40,00 LF 273.00 37,00 LF 114,00 55,00 LF 322,00 40,00 LF 306,00 48,00 LF 227,00 55,00 LF 24,00 73,00 LF 700,00 24,00 LF 32,00 50,00 LF 203,00 52,00 LF 24,00 60,00 LF 54,00 84,00 LF 51,00 94,00 SY 67,00 75,00 Storm Sewer Total SY 10,00 10,00 CY 4,100,00 11,00 CY 1,300,00 40,00 CY 1,300,00 40,00 SY 11,512,00 1,50 SY 11,512,00 9,00 LF 4,907,00 7,00 LF 1,809,00 18,00 SY 636,00 55,00 SY 99,00 48,00 SY 2,311,00 45,00 SY 82,00 50,00 SY 82,00 50,00 EA 4,00 16,00,00 EA 4,00 16,00,00 EA 3,00 280,00 EA 3,00 280,00 EA 3,00 280,00 SY 32,311,00 0,45 SY 32,310,00 0,45 SY 32,311,00 0,45

IMPROVEMENT DISTRICT # BN-20-F1

Sanitary Sewer, Water Main, Storm Sewer, Paving, Site Grading, Street Lights & Incidentals

83 Remove Base	EA		510.00	510,00
84 F&I Conductor #6 USE Cu	LF	10,905.00	1.45	15,812.25
85 F&I Innerduct 1.5" Dia	LF	3,227.00	6,50	20,975.50
86 F&I Luminaire Type A	EA	17.00	1,100.00	18,700.00
87 F&l Light Standard Type A	EA	17.00	1,700.00	28,900.00
88 F&I Pull Box	EA	3.00	830.00	2,490,00
		Stree	et Lighting Total	98,367,75
Signing				
89 F&I Sign Assembly	EA	4.00	55,00	220.00
90 F&I Sign Assembly & Anchor	EA	20.00	75.00	1,500.00
91 F&I Diamond Grade Cubed	SF	85.10	25,00	2,127.50
92 F&I High Intensity Prismatic	SF	32,00	20.00	640.00
93 F&I Barricade Type III	EA	4.00	475.00	1,900.00
			Signing Total	6,387.50
LOMR-F				
94 Topsoil - Strip	LS	1.00	145,000.00	145,000.00
95 Topsoil - Spread	LS	1,00	74,000.00	74,000.00
96 Fill - Contractor Supply	CY	30,586,00	12,00	367,032,00
97 Mulching Type 1 - Hydro	SY	102,443.00	0.45	46,099.35
98 Seeding Type C	SY	102,443.00	0.30	30,732.90
			LOMR-F Total	662,864.25
Miscellaneous		104: 4-1		"
99 Stormwater Management	LS	1.00	1,500.00	1,500.00
100 Temp Construction Entrance	EA	2.00	1,400.00	2,800.00
101 Inlet Protection - New Inlet	EA	23.00	210.00	4,830,00
102 Inlet Protection - Existing Inlet	EA	16.00	160,00	2,560.00
		Misc	ellaneous Total	11,690.00
		Total Cor	struction in \$	2,091,266.50
		Engineering	8.10 %	169,392.59
		Legal & Misc	2.05 %	42,870.96
		Contingencies	6.83 %	142,833.50
		Administration	2.73 %	57,091.58
		Interest	2.73 %	57,091,58
		Total Est	timated Costs	2,560,546.70
		Spec	ial Assessments	1,871,167.97
		LOMR - De	eveloper Funded	689,378.82

IN WITNESS THEREOF, I have hereunto set my hand and seal

Date: 05/14/2020

Tom Knakmuhs

Assistant City Engineer





Engineering Department

225 4th Street North Fargo, ND 58102

Phone: 701.241.1545 | Fax: 701.241.8101 Email feng@FargoND.gov

www.FargoND.gov

Honorable Board of City Commissioners City of Fargo Fargo, ND

Re:

Improvement District No. PN-20-A1

Dear Commissioners:

Bids were opened at 2:30 PM on Wednesday, May 13, 2020, for Asphalt Wear Course & Incidentals, Improvement District No. PN-20-A1, located Citywide.

The bids were as follows:

FM Asphalt	\$1,717,959.00
Border States Paving, Inc.	\$1,731,151.15
Northern Improvement Co.	\$1,766,582.40
Central Specialties, Inc.	\$2,028,678.08

Engineer's Estimate

\$1,962,385.00

The special assessment escrow is not required.

This office recommends award of the contract to FM Asphalt in the amount of \$1,717,959.00 as the lowest and best bid. No protests have been received.

Sincerely,

Thomas Knakmuhs

Assistant City Engineer

TAK/klb

IMPROVEMENT DISTRICT # PN-20-A1

Asphalt Wear Course & Incidentals

Put asphalt wear course on streets in 5 different areas of Fargo.

WHEREAS, bids have been opened and filed for the above described Improvement District for City of Fargo, North Dakota; and WHEREAS, an estimate of the cost of work is required by the engineer for the City of Fargo, North Dakota;

NOW THEREFORE Tom Knakmuhs, do hereby certify as follows:

That I am the Assistant City Engineer for the City of Fargo, North Dakota;

That the following is detailed statement of the estimated cost of the job described as:

Asphalt Wear Course & Incidentals Improvement District # PN-20-A1 of the City of Fargo, North Dakota.

Line	Description	Unit	Quantity	Unit Price (\$)	Amount (\$
Sectio	n1				
1	Repair Inlet	EA	2.00	410.00	820.0
2	F&I Repair Band 4" thru 12" Dia	EA	2.00	860.00	1,720.0
3	Adjust Curb & Gutter'- Mud/Sand Jack	LF	500.00	11.00	5,500.0
4	Rem & Repl Curb & Gutter	LF	500.00	42.00	21,000.0
5	Adjust Driveway - Mud/Sand Jack	SF	500.00	3.15	1,575.0
6	Rem & Repl Driveway 7" Thick Reinf Conc	SY	100.00	97.00	9,700.0
7	F&I Aggregate for Asph Pavement FAA 43	TON	944.00	38.00	35,872.0
8	F&I Asphalt Cement PG 58H-34	TON	55.00	535.00	29,425.0
9	Rem & Repl Casting - Inlet	EA	1.00	480.00	480.0
	Casting to Grade - no Conc	EA	7.00	200.00	1,400.0
11	GV Box to Grade - no Conc	EA	1.00	190.00	190.0
12	Rem & Repl Pavement 8" Thick Asph	SY	100.00	59.00	5,900.00
13	Mill / Grind Asphalt Pvmt Along Curb	LF	3,443.00	1.20	4,131.6
	Mill / Grind Asphalt Pvmt 1" to 2" Thick	SY	100.00	7.00	700.0
	Sodding	SY	100.00	31.00	3,100.00
16	Traffic Control - Minor	LS	1.00	400.00	400.00
				Section 1 Total	121,913.6
ectio	n 2				
17	Repair Inlet	EA	1.00	410.00	410.00
200	Adjust Curb & Gutter - Mud/Sand Jack	LF	400.00	11.00	4,400.00
1115-1	Rem & Repl Curb & Gutter	LF	400.00	42.00	16,800.00
	Adjust Driveway - Mud/Sand Jack	SF	400.00	3.15	1,260.00
	Rem & Repl Driveway 7" Thick Reinf Conc	SY	100.00	97.00	9,700.00
	F&I Aggregate for Asph Pavement FAA 43	TON	378.00	44.00	16,632.0
	F&I Asphalt Cement PG 58H-34	TON	21.00	535.00	11,235.0
	Casting to Grade - no Conc	EA	3.00	200.00	600.0
	GV Box to Grade - no Conc	EA	1.00	190.00	190.00
	Mill / Grind Asphalt Pvmt Along Curb	LF	1,578.00	1.20	1,893.60
	Mill / Grind Asphalt Pvmt 1" to 2" Thick	SY	175.00	7.00	1,225.0
	Sodding	SY	50.00	31.00	1,550.00
	Traffic Control - Minor	LS	1.00	400.00	400.00
	Traine Series Minor			Section 2 Total	66,295.60
Sectio	n3				
SOF	Repair Inlet	EA	8.00	380.00	3,040.00
	Adjust Curb & Gutter - Mud/Sand Jack	LF	6,000.00	11.00	66,000.00
	Land Control of the C	LF	3,000.00	42.00	126,000.00
	Rem & Repl Curb & Gutter F&l Sidewalk 4" Thick Reinf Conc	SY	20.00	65.00	1,300.00
	F&I Sidewalk 6" Thick Reinf Conc	SY	109.00	70.00	7,630.00
	Remove Sidewalk All Thicknesses All Types	SY	76.00	20.00	1,520.00
		SF	4,000.00	3.15	12,600.00
	Adjust Driveway - Mud/Sand Jack		200.00	70.00	14,000.00
	Rem & Repl Driveway 6" Thick Reinf Conc	SY			
38	F&I Det Warn Panels Cast Iron	SF	181.00	52.00	9,412.0

IMPROVEMENT DISTRICT # PN-20-A1

Asphalt Wear Course & Incidentals

20 0 6	Davi Davissa & Cil Thial. Assa	SY	200.00	F0.00	44 000 0
	k Repl Pavement 6" Thick Asph gregate for Asph Pavement FAA 43	TON	7,000.00	59.00 38.00	11,800.00 266,000.00
	sphalt Cement PG 58H-34	TON	392.00	535.00	209,720.00
	g to Grade - no Conc	EA	68.00	200.00	13,600.00
	x to Grade - no Conc	EA	37.00	190.00	7,030.00
	Frind Asphalt Pymt Along Curb	LF	33,233.00	1.20	39,879.60
	Grind Asphalt Pvmt 1" to 2" Thick	SY	150.00	7.00	1,050.00
	Epoxy Line 4" Wide	LF	500.00	3.20	1,600.00
	Epoxy Line 4" Wide	LF	118.00	6.35	749.30
	Epoxy Line 24" Wide	LF	150.00	20.00	3,000.00
The second second second second		SF	86.00	18.25	1,569.50
and the second second second	Epoxy Message	SY	500.00	31.00	15,500.00
50 Soddin	<u> </u>	LS	1.00	3,100.00	a comment to the
51 Tranic	Control - Type 1			ection 3 Total	3,100.00 816,100.40
Section 4				ection 3 Total	810,100.40
OVER STATE					
52 Repair		EA	1.00	380.00	380.00
2000	epair Band 4" thru 12" Dia	EA	1.00	860.00	860.00
	Curb & Gutter - Mud/Sand Jack	LF	600.00	11.00	6,600.00
55 Rem 8	Repl Curb & Gutter	LF	600.00	42.00	25,200.00
56 F&I Sid	dewalk 6" Thick Reinf Conc	SY	35.00	70.00	2,450.00
	ve Sidewalk All Thicknesses All Types	SY	35.00	20.00	700.00
58 Adjust	Driveway - Mud/Sand Jack	SF	600.00	3.15	1,890.00
59 Rem 8	Repl Driveway 6" Thick Reinf Conc	SY	50.00	80.00	4,000.00
60 F&I De	t Warn Panels Cast Iron	SF	72.00	52.00	3,744.00
61 F&I Ag	gregate for Asph Pavement FAA 43	TON	994.00	38.00	37,772.00
62 F&I As	phalt Cement PG 58H-34	TON	56.00	535.00	29,960.00
63 Castin	g to Grade - no Conc	EA	8.00	200.00	1,600.00
64 GV Bo	x to Grade - no Conc	EA	4.00	190.00	760.00
65 Mill / G	irind Asphalt Pvmt Along Curb	LF	4,564.00	1.20	5,476.80
66 Mill / G	irind Asphalt Pvmt 1" to 2" Thick	SY	100.00	7.00	700.00
67 Soddin	ng .	SY	150.00	31.00	4,650.00
68 Traffic	Control - Minor	LS	1.00	2,300.00	2,300.00
		CONTRACTOR STATE OF THE STATE OF	S	ection 4 Total	129,042.80
Section 5					
69 Repair	Inlet	EA	8.00	380.00	3,040.00
70 F&I Re	pair Band 4" thru 12" Dia	EA	1.00	860.00	860.00
71 Adjust	Curb & Gutter - Mud/Sand Jack	LF	4,000.00	11.00	44,000.00
72 Rem &	Repl Curb & Gutter	LF	3,000.00	42.00	126,000.00
73 F&I Sid	dewalk 6" Thick Reinf Conc	SY	44.00	70.00	3,080.00
74 Remov	ve Sidewalk All Thicknesses All Types	SY	20.00	11.00	220.00
75 Adjust	Driveway - Mud/Sand Jack	SF	4,000.00	3.15	12,600.00
76 Rem &	Repl Driveway 6" Thick Reinf Conc	SY	100.00	80.00	8,000.00
77 F&I De	t Warn Panels Cast Iron	SF .	52.00	52.00	2,704.00
78 F&I Ag	gregate for Asph Pavement FAA 43	TON	4,762.00	38.00	180,956.00
0220 MEAN	phalt Cement PG 58H-34	TON	267.00	535.00	142,845.00
80 Casting	g to Grade - no Conc	EA	41.00	200.00	8,200.00
81 GV Bo	x to Grade - no Conc	EA	10.00	190.00	1,900.00
60-01	rind Asphalt Pvmt Along Curb	LF	21,743.00	1.20	26,091.60
83 Mill / G	rind Asphalt Pvmt 1" to 2" Thick	SY	150.00	7.00	1,050.00
84 Soddin	g	SY	500.00	31.00	15,500.00
85 Paint E	poxy Line 24" Wide	LF	208.00	20.00	4,160.00
86 Traffic	Control - Type 1	LS	1.00	3,400.00	3,400.00
			S	ection 5 Total	584,606.60

IMPROVEMENT DISTRICT # PN-20-A1

Asphalt Wear Course & Incidentals

nstruction in \$	Total Co
10.00 %	Engineering
3.00 %	Legal & Misc
10.00 %	Contingencies
4.00 %	Administration
4.00 %	Interest
timated Costs	Total E
cial Assessments	Spe
funded Costs	Ū
	3.00 % 10.00 % 4.00 %

IN WITNESS THEREOF, I have hereunto set my hand and seal

Date: 05/13/2020

Tom Knakmuhs

Assistant City Engineer

PE-0050 III





Engineering Department

225 4th Street North Fargo, ND 58102

Phone: 701.241.1545 | Fax: 701.241.8101 Email feng@FargoND.gov

www.FargoND.gov

Honorable Board of City Commissioners City of Fargo Fargo, ND

Re:

Improvement District No. SL-20-C1

Dear Commissioners:

Bids were opened at 2:30 PM on Wednesday, May 13, 2020, for Street Lighting & Incidentals, Improvement District No. SL-20-C1, located at 19th Avenue North to 32nd Avenue North, between University Drive North and Broadway North, on 12th Avenue North to 14th Avenue North, and between Oak Street North and Elm Street North.

The bids were as follows:

Strata Corp.	\$736,555.00
Moorhead Electric	\$803,084.60
Fargo Electric Construction	\$849,402.80

Engineer's Estimate

\$824,841.95

The special assessment escrow is not required.

Two protests were received amounting to less than 1% of the Improvement District. We recommend that the protest be declared insufficient and the contract be awarded to Strata Corp. in the amount of \$736,555.00 as the lowest and best bid.

Sincerely,

Thomas Knakmuhs
Assistant City Engineer

TAK/klb

IMPROVEMENT DISTRICT # SL-20-C1

Street Lighting & Incidentals

19th Avenue North to 32nd Avenue North and between University Drive North and Broadway North.

12th Avenue North to 14th Avenue North and between Oak Street North and Elm Street North.

WHEREAS, bids have been opened and filed for the above described Improvement District for City of Fargo, North Dakota; and WHEREAS, an estimate of the cost of work is required by the engineer for the City of Fargo, North Dakota;

NOW THEREFORE Tom Knakmuhs, do hereby certify as follows:

That I am the Assistant City Engineer for the City of Fargo, North Dakota;

That the following is detailed statement of the estimated cost of the job described as:

Street Lighting & Incidentals Improvement District # SL-20-C1 of the City of Fargo, North Dakota.

Line Description	Unit	Quantity	Unit Price (\$)	Amount (\$)
Street Lighting 19 to 32 and Univ to Bdwy				
1 Remove Feed Point	EA	1.00	100.00	100.00
2 F&I Base 5' Deep Reinf Conc	EA	132.00	600.00	79,200.00
3 F&I Conductor #6 USE Cu	LF	61,185.00	1,25	76,481.25
4 F&I Innerduct 1.5" Dia	LF	19,795.00	6.50	128,667.50
5 F&I Luminaire Type A	EA	132.00	225.00	29,700.00
6 F&I Pull Box	EA	10.00	800.00	8,000.00
7 F&I Light Standard Type A	EA	132.00	1,200.00	158,400.00
8 Rem & Repl Sidewalk 4" Thick Reinf Conc	SY	100.00	105.00	10,500.00
9 Rem & Repl Sidewalk 6" Thick Reinf Conc	SY	50.00	125.00	6,250.00
10 Traffic Control - Minor	LS	1.00	2,000.00	2,000.00
	Street Lighting	19 to 32 and Ur	niv to Bdwy Total	499,298.75
Street Lighting Oak St and Elm St			= 1/ vivia partil	
11 F&I Base 5' Deep Reinf Conc	EA	18.00	500.00	9,000.00
12 F&I Conductor #6 USE Cu	LF ,	8,436.00	1.25	10,545.00
13 F&I Innerduct 1.5" Dia	LF	2,703.00	6.50	17,569.50
14 F&I Luminaire Type C	EA	18.00	1,150.00	20,700.00
15 F&I Light Standard Type C	EA	18.00	1,100.00	19,800.00
	Street	Lighting Oak St	and Elm St Total	77,614.50
Street Lighting 12th St N				
16 Remove Street Light	EA	16.00	250.00	4,000.00
17 Remove Feed Point	EA	1.00	100.00	100.00
18 F&I Base 6' Deep Reinf Conc	EA	22.00	500.00	11,000.00
19 Remove Base	EA	16.00	800.00	12,800.00
20 F&I Conductor #6 USE Cu	LF	11,580.00	1.25	14,475.00
21 F&I Innerduct 1.5" Dia	LF	3,860.00	6.50	25,090.00
22 F&I Luminaire Type B	EA	23.00	350.00	8,050.00
23 F&I Pull Box	EA	2.00	800.00	1,600.00
24 F&I Light Standard Type B	EA	22.00	1,250.00	27,500.00
		Street Lightin	g 12th St N Total	104,615.00
Street Lighting 9-1/2 St N and 10th St N, 30 to 31 Ave N				U SE VEIN SE
25 Remove Street Light	EA	9.00	250.00	2,250.00
26 F&I Base 5' Deep Reinf Conc	EA	13.00	500.00	6,500.00
27 Remove Base	EA	9.00	800.00	7,200.00
28 F&I Conductor #6 USE Cu	LF	5,781.00	1.25	7,226.25
29 F&I Innerduct 1.5" Dia	LF	1,927.00	6.50	12,525.50
30 F&I Luminaire Type A	EA	13.00	225.00	2,925.00
31 F&I Pull Box	EA	1.00	800.00	800.00
32 F&I Light Standard Type A	EA	13.00	1,200.00	15,600.00
	Street Lighting 9-1/2 St N an	d 10th St N, 30 t	o 31 Ave N Total	55,026.75
		Total Co	nstruction in \$	736,555.00

IMPROVEMENT DISTRICT # SL-20-C1

Street Lighting & Incidentals

Speci Utility Funds - Sti	al Assessments	860,321.71 104,565.35
Total Estimated Costs		964,887.05
Interest	4.00 %	29,462.20
Administration	4.00 %	29,462.20
Contingencies	10.00 %	73,655.50
Legal & Misc	3.00 %	22,096.65
Engineering	10.00 %	73,655.50

IN WITNESS THEREOF, I have hereunto set my hand and seal

Date: 05/13/2020

Tom Knakmuhs

Assistant City Engineer

COVER SHEET CITY OF FARGO PROJECTS

This sheet must be completed and turned in with <u>all</u> City of Fargo projects. <u>NO</u> items will be accepted by either the City Commission Office or the City Auditor's Office without this cover sheet attached and properly filled out.

Exact, full name of Improvement District as it will appear in the Contract;

Sanitary Sewer, Water Main, Storm Sewer, Paving, Street Lights & Incidentals

Improven	nent District No. BN-2	20-H	-]:	
	Call For Bids		May 18	, <u>2020</u>
	Advertise Dates	•	May 25 & June 1	, <u>2020</u>
	Bid Opening Date	****	June 10	, <u>2020</u>
	Substantial Completion Date		June 18	, <u>2021</u>
	Final Completion Date		July 16	, <u>2021</u>
N/A	PWPEC Report (Attach Copy)	Part of 2020	CIP	
X	Engineer's Report (Attach Cop	py)		
X	Direct City Auditor to Advertise	e for Bids		
X	Bid Quantities (Attach Copy fo	r Auditor's Of	ffice Only)	
X	Notice to Property Owners (Da	an Eberhardt)		
Project E	ngineerJason Satterl	und	- :	
Phone No	o. (701) 241-15	45	-	
The items	s listed above are for use on all checked <u>only</u> when all or part c	City projects of a project is	. The additional items listed to be special assessed:	d below
X	Create District (Attach Copy of	f Legal Descr	iption)	
<u>X</u>	Order Plans & Specifications			
X	Approve Plans & Specification	ıs		
X	Adopt Resolution of Necessity	,		
N/A	Approve Escrow Agreement (A	Attach Copy f	or Commission Office Only)	
X	Assessment Map (Attach Cop	y for Auditor's	s Office Only)	

ENGINEER'S REPORT

SANITARY SEWER, WATER MAIN, STORM SEWER, PAVING, STREET LIGHTS & INCIDENTALS

IMPROVEMENT DISTRICT NO. BN-20-H

Nature & Scope

This project is for new construction of underground utilities, asphalt pavement and incidentals on 49th Street South from 36th Avenue South approximately 1200' south to Merrifield Way South, on Merrifield Way South east of 49th Street South, and on 37th Avenue South from Merrifield Way approximately 200' east to the western boundary of Sincebaugh Addition.

<u>Purpose</u>

This project is to provide infrastructure for new residential housing within Valley View Estates as requested by the Developer.

Feasibility

The estimated cost of construction is \$1,858,757.

The costs for the improvement district are estimated as follows:

Underground & Paving Costs	\$ 1,858,757
Plus 10% Engineering Fee:	\$ 185,876
Plus 4% Administration Fee:	\$ 74,350
Plus 3% Legal Fee:	\$ 55,763
Plus 4% Interest Fee:	\$ 74,350
Plus 10% Contingency:	\$ 185,876
Total Estimated Paving Cost:	\$ 2,434,971
Underground & Paving Amount Special Assessed:	\$ 2,434,971

Project Funding Summary		
Special Assessments	100.00%	\$2,434,971.15
Total Estimated Project Cost		\$2,434,971.15

We believe this project to be cost effective.

Tom Knakmuhs, P.E. Assistant City Engineer

CITY OF FARGO ENGINEERING DEPARTMENT

LOCATION & COMPRISING

SANITARY SEWER, WATER MAIN, STORM SEWER, PAVING, STREET LIGHTS & INCIDENTALS

IMPROVEMENT DISTRICT NO. BN-20-H

LOCATION:

On 49th Street South from 36th Avenue South approximately 1200' south to Merrifield Way South.

On Merrifield Way South east of 49th Street South.

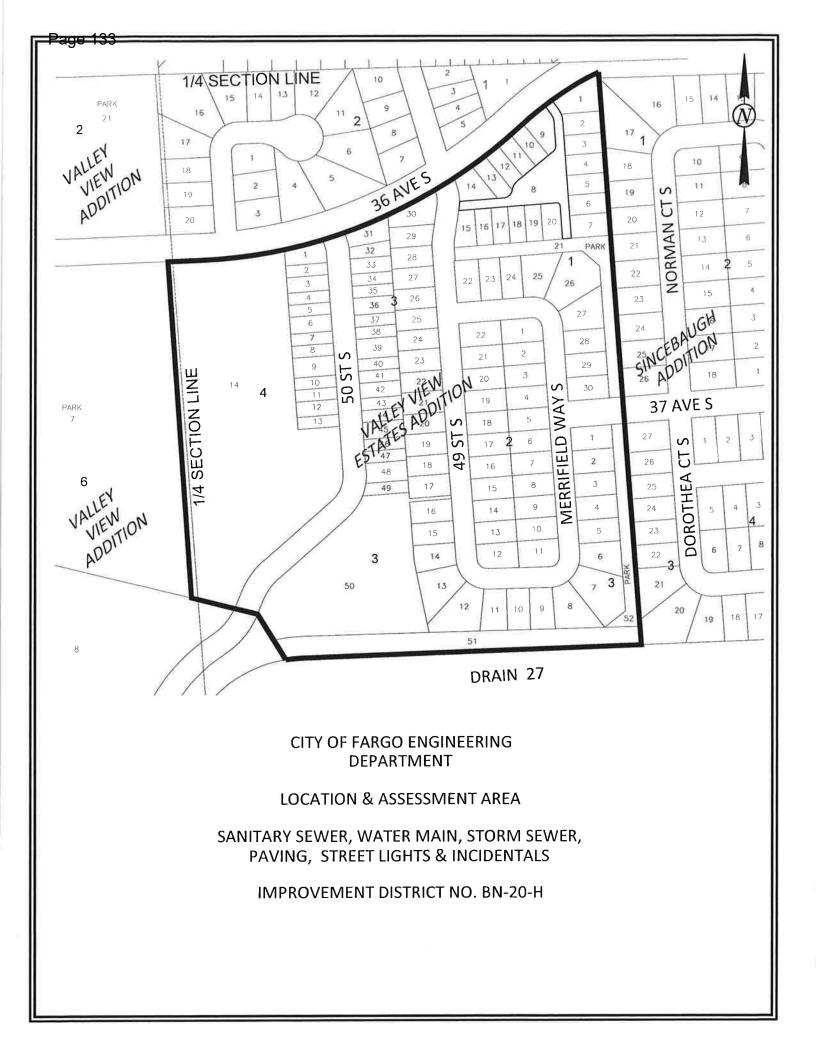
On 37th Avenue South from Merrifield Way approximately 200' east to the western boundary of Sincebaugh Addition.

COMPRISING:

All of the unplatted land in the Southeast Quarter of Section 28, T139N, R49W, south of 36th Avenue South and north of Drain 27.

All to be platted as Valley View Estates Addition.

All the foregoing located in City of Fargo, Cass County North Dakota.



COVER SHEET CITY OF FARGO PROJECTS

This sheet must be completed and turned in with <u>all</u> City of Fargo projects. <u>NO</u> items will be accepted by either the City Commission Office or the City Auditor's Office without this cover sheet attached and properly filled out.

Exact, full name of Improvement District as it will appear in the Contract:

Sanitary Sewer, Water Main, Storm Sewer, Paving, Site Grading, Street Lights & Incidentals

Improven	nent District No. <u>BN-20-K</u>	
	Call For Bids	May 18 , <u>2020</u>
	Advertise Dates	May 25 & June 1 , 2020
	Bid Opening Date	June 10, <u>2020</u>
	Substantial Completion Date	October 15 , 2020
	Final Completion Date	November 15 , 2020
<u>N/A</u>	PWPEC Report (Attach Copy) - P	art of 2020 CIP
X	Engineer's Report (Attach Copy)	
<u>X</u>	Direct City Auditor to Advertise for	Bids
X	Bid Quantities (Attach Copy for Au	ditor's Office Only)
X	Notice to Property Owners (Dan E	berhardt) ·
Project E	ngineer <u>Jason Leonard</u>	
Phone No	o. (701) 241-155	5
	s listed above are for use on all City checked <u>only</u> when all or part of a p	projects. The additional items listed below project is to be special assessed:
X	Create District (Attach Copy of Leg	gal Description)
X	Order Plans & Specifications	
X	Approve Plans & Specifications	
X	Adopt Resolution of Necessity	
N/A	Approve Escrow Agreement (Attac	h Copy for Commission Office Only)
X	Assessment Map (Attach Copy for	Auditor's Office Only)

ENGINEER'S REPORT

SANITARY SEWER, WATER MAIN, STORM SEWER, PAVING, SITE GRADING, STREET LIGHTS & INCIDENTALS

IMPROVEMENT DISTRICT NO. BN-20-K

Nature & Scope

This project is for the new construction of underground utilities, asphalt pavement, site grading, and incidentals on 65th Avenue South from 25th Street South to 180' west of 26th Street South. On 66th Avenue South between Toronto Loop South and 26th Street South. On 67th Avenue South from 25th Street South to Drain 53. On 26st Street South between 65th Avenue South and 67th Avenue South. On Toronto Loop South between 26th Street South and 67th Avenue South. Adjacent to the Drain 53 ROW between 65th Avenue South to Golden Valley Parkway South.

Purpose

This project is to provide infrastructure for new residential housing within Golden Valley Fourth Addition as requested by the Developer.

Feasibility

The estimated cost of construction is \$2,915,737.55.

The costs for the improvement district are estimated as follows:

LOMR Costs	\$	151,300.00
Plus 4% Engineering Oversight Fee:	\$	6,052.00
Total Estimated Developer Funded Cost:	\$	157,352.00
LOMR Amount Developer Funded:	 \$	157,352.00

CDWIID Special Assessment		<u>,</u>	267 202 05
CRWUD Special Assessment) = (\$	367,303.95
Plus 10% Engineering Fee:		\$	36,730.40
Plus 4% Administration Fee:		\$	14,692.16
Plus 3% Legal Fee:		\$	11,019.12
Plus 4% Interest Fee:		\$	14,692.16
Plus 10% Contingency:		\$	36,730.40
Total Estimated Paving Cost:		\$	481,168.17
CRWUD Amount Special Assessed:		\$	481,168.17

Underground & Paving Costs	:=:	\$	2,397,133.60
Plus 10% Engineering Fee:		\$	239,713.36
Plus 4% Administration Fee:		\$	95,885.34
Plus 3% Legal Fee:		\$	71,914.01
Plus 4% Interest Fee:		\$	95,885.34
Plus 10% Contingency:		\$	239,713.36
Total Estimated Paving Cost:	\$ 3,140,245.02		
			_
Underground & Paving Amount Special Assessed:		\$ 3	3,140,245.02

Project Funding Summary	e.		
Developer Funded - LOMR	4.16%	\$	157,352.00
Cass Rural Water User District Special Assessment	12.73%	\$	481,168.17
Special Assessments	83.10%	\$ 3	3,140,245.02
Total Estimated Project Cost		\$ 3	3,778,765.19

We believe this project to be cost effective.

Tom Knakmuhs, P.E. Assistant City Engineer

CITY OF FARGO ENGINEERING DEPARTMENT

LOCATION AND COMPRISING

SANITARY SEWER, WATER MAIN, STORM SEWER, PAVING, SITE GRADING, STREET LIGHTS & INCIDENTALS

IMPROVEMENT DISTRICT NO. BN-20-K

LOCATION:

On 65th Avenue South from 25th Street South to 180' west of 26th Street South. On 66th Avenue South between Toronto Loop South and 26th Street South. On 67th Avenue South from 25th Street South to Drain 53. On 26st Street South between 65th Avenue South and 67th Avenue South. On Toronto Loop South between 26th Street South and 67th Avenue South. Adjacent to the Drain 53 ROW between 65th Avenue South to Golden Valley Parkway South.

COMPRISING:

Lots 18 through 32, Block 1.
All platted within South Haven Subdivision.

All of the unplatted land bound by the Northern line of Golden Valley Addition and Golden Valley 2nd Addition, western right of way of 25th Street South, Southern line of South Haven Subdivision and the western line of Golden Valley Addition along Cass County Drain 53.

All the foregoing located in the City of Fargo, Cass County, North Dakota for the future Golden Valley Fourth Addition.



CITY OF FARGO ENGINEERING DEPARTMENT

LOCATION & ASSESSMENT AREA

SANITARY SEWER, WATER MAIN, STORM SEWER, PAVING, SITE GRADING, STREET LIGHTS & INCIDENTALS

IMPROVEMENT DISTRICT NO. BN-20-K